Railhead Scrub Preserve

Land Management Plan



Managed by
Conservation Collier Program
Collier County

[February, 2007 – February 2017]

Prepared by: URS Corporation, with the cooperation of The Institute for Regional Conservation

Prepared for: Conservation Collier Program

December 2006

Railhead Scrub Preserve

Land Management Plan Executive Summary

Lead Agency: Conservation Collier Land Acquisition Program

Properties included in this Plan: Railhead Scrub Preserve

Acreage Breakdown:

Natural Community	Acreage
Xeric Uplands	38.8
Mesic Flatwoods	32.0
Dome Swamp	5.5
Depression Marsh	0.5

Management Responsibilities:

Agency: Collier County Environmental Services Department - Conservation Collier Land

Acquisition Program

<u>Lead Manager</u>: Alexandra J. Sulecki, Program Coordinator Preserve Manager: Melissa Hennig, Environmental Specialist

Designated Land Use: Preservation

Unique Features: Xeric uplands Habitat, particularly valuable for gopher tortoises.

Archaeological/Historical: N/A

Management Needs:

Fencing and control of ORV trespass;

Solid waste removal y dumping control;

Monitoring of biological resources;

Exotic plant removal and maintenance;

Restoration of some areas after exotic removal;

Restoration of extirpated native plant and animal species;

Implementation of a prescribed fire program;

Habitat management to enhance protection of native and listed species population; and

Planning of required facilities for intended public use;

Acquisition Needs: None

Surplus Lands: None

Public Involvement:

Working with Mediterra Community, Railhead Industrial Park property owners and Collier County Sheriff's Department to control trespass issues.

Table of Contents

LAND MANAGEMENT PLAN EXECUTIVE SUMMARY	II
LIST OF TABLES	VI
LIST OF FIGURES	VI
LIST OF APPENDICES	VII
1.0 INTRODUCTION	1
1.1 Purpose of the Project and Scope of the Plan	1
1.2 Regional Significance of the Railhead Preserve	3
1.3 Land Acquisition	3
1.4 Nearby Public Lands and Designated Water Resources	6
1.5 Management Authority	6
1.6 Public Involvement	6
2.1 Physiography	
2.1.1 Topography and Geomorphology	
2.1.2 Geology	
2.1.3 Soils	
2.2 Climate	9
2.3 Natural Communities	11
2.3.1 Scrub/Scrubby Flatwoods	
2.3.2 Mesic Flatwoods	14
2.3.3 Dome Swamp	
2.3.4 Depression Marsh	18
2.4 Native Plant and Animal Species	19
2.5 Listed Species	22
2.5.1 Listed Plant Species	22
2.5.2 Listed Animal Species	25
2.6 Invasive Non-native and Problem Species	26
2.6.1 Invasive and Problem Plant Species	
2.6.2 Invasive and Problem Animal Species	27
2.7 Forest Resources	28

2.8 Mineral Resources	28
2.9 Archaeological, Historical and Cultural Resources	28
2.10 Scenic Resources	29
3.0 USE OF THE PROPERTY	30
3.1 Previous and Current Use	30
3.2 Planned Uses and Assessment of their Impacts	30
3.2.1 Identification of Public Uses Consistent with Preservation, Enhancement, Restoration	
Conservation and Maintenance of the Resource	30
3.2.2 Planned Public Uses and Assessment of Impacts	31
3.3 Adjacent Land Uses	31
3.4 Potential Surplus Lands	31
3.5 Prospective Land Acquisitions	32
3.6 Analysis of Multiple-Use Potential	32
4.0 MANAGEMENT ISSUES, GOALS AND OBJECTIVES	35
4.1 Management Framework	35
4.1.1 CARL/Florida Forever Management Prospectus	
4.1.2 FCT Management Commitments	
4.1.4 Manager	
4.1.5 Preserve Rules and Regulations	36
4.1.6 Land Management Review and Revision Summary	
4.2 Desired Future Conditions	37
4.3 Major Accomplishments during previous years	38
4.4 Goals for the 10 year period 2007-2016	
4.5 Control of Human Impacts	
4.5.2 Control Dumping	
4.5.3 Control Impacts from Adjacent Land Development	
4.6 Research and Monitoring	41
4.7 Control Exotic, Invasive and Problem Species	 4 2
4.7.1 Exotic Plant Control by Habitat.	
4.7.2 Exotic Plant Control Methodology	
4.7.3 Other Problem Species Management	

4.8 Additional Measures to Restore Native Vegetation	. 46
4.8.1 Soil Management	
4.8.2 Natural Communities Management	. 47
4.9 Prescribed Fire Program	. 48
4.10 Enhance Native and Listed Species Management	. 51
4.10.1 Native Wildlife Management	
4.10.2 Listed Species Management	
4.10.2.1 Management of listed plant species	
4.10.2.2 Management of listed animal species	. 53
4.11 Develop Required Facilities for Intended Public Uses	. 53
4.12 Establish and Operational Plan for the Railhead Scrub Preserve	. 54
4.12.1 Maintenance	
4.12.2 Estimated Annual Costs and Funding Sources	. 54
4.12.2 Potential for Contracting Restoration and Management Activities by Private Vendors	58
4.12.3 Management Zones	. 58
4.12.4 Education and Training	. 58
4.13 Disaster Preparedness	. 59
4.14 Partnerships and Regional Coordination	. 59
4.14.1 Interdepartmental Partnerships and Agreements	
4.14.2 Cooperating Agencies	
4.14.3 Land Use Coordination	. 60
5 O LITERATURE CITED	61

List of Tables

Table 1: Acquisition History and Status for Railhead Scrub Preserve	3
Table 2: Public Lands and Designated Water Resources Located near the Railhead	
Scrub Preserve	6
Table 3: Summary of Natural Communities in the Railhead Scrub Preserve	11
Table 4: Breeding bird species recorded in the Bonita Springs Quadrangle in the	
vicinity of the Railhead Scrub Preserve.	21
Table 5: Rare Plant Species at Railhead Scrub Preserve	22
Table 6: Invasive plant species at Railhead Scrub Preserve	27
Table 7: Recommended Acquisition Priorities	32
Table 8: Analysis of Multiple-Use Potential in the Railhead Scrub Preserve	34
Table 10: Burn Zones for Fire-Dependent Natural Communities	49
Table 11: Estimated Annual Land Management Budget	56
Table 12: Potential Contracting for Restoration and Management Activities	58

List of Figures

- Figure 1: Natural Preserves and Designated Water Resources Existing in Collier County
- Figure 2: Previous Distribution of Scrub Habitat in Collier County
- Figure 3: General View of the Railhead Scrub Preserve showing Existing Conditions
- Figure 4: Soil Units at the Railhead Scrub Preserve
- Figure 5: Distribution of Main Natural Communities in the Railhead Scrub Preserve
- Figure 6: Historical Aerial Photographs
- Figure 7: Properties Recommended for Acquisition
- Figure 8: Railhead Scrub Preserve Perimeter Fence and Berm
- Figure 9: Preliminary Delineation of Fire Lines and Burn Units
- Figure 10: Railhead Scrub Preserve Conceptual Masterplan

List of Appendices

- **Appendix 1:** Ordinance 2002-63
- **Appendix 2:** List of Plant Species Observed at the Railhead Scrub Preserve
- **Appendix 3:** Lists of Birds observed by Mr. Doug Suitor from Collier County Environmental Services Department in 2004 and 2006
- **Appendix 4:** Florida Natural Areas Inventory (FNAI) Managed Area Tracking Record and Element Occurrence Summary; FNAI ranking system explanation
- **Appendix 5:** Collier County Parks Ordinance and Amendments

1.0 Introduction

The Railhead Scrub Preserve is an 80-acre natural area located in the northwest corner of Collier County, to the South of the Railhead Industrial Park and East of Old US 41 (Section 10 Township 48 Range 25). The preserve protects significant areas of xeric upland habitat in the northwest corner of Collier County surrounded by industrial and commercial developments to the west and north, by the Mediterra community to the east, and by undeveloped land to the south. Current physical access to the preserve is from Old US 41 through Sun Century Road, a private road.

The Conservation Collier Program acquired the Railhead Preserve in 2004. The preserve includes approximately 70 acres of upland habitats, primarily Xeric Uplands (Scrub/Scrubby Flatwoods) and Mesic Flatwoods; and 10 acres of wetland habitats including Dome Swamp and Depression Marsh. The project was purchased with funds from Conservation Collier Program. The County holds fee simple title to the Railhead Scrub Preserve. The Conservation Collier Program manages these lands under authority granted by the Collier County Code. Conservation and preservation is the designated single use of the property.

Management activities allowed are those necessary to preserve, enhance, restore, conserve and maintain environmentally-endangered lands for the benefit of present and future generations. Uses of the site must be consistent with the preservation, enhancement, restoration, conservation, and maintenance of the resource.

This is the initial management plan for the Railhead Scrub Preserve. This 10-year land management plan departed from the Interim Management Plan prepared by the Collier County Environmental Services Department in September 2004. Grant funding will continue to be sought for post acquisition funding and management. This management plan is developed to comply with general State Grant Award Agreements and may be modified if required to further goals of specific grant applications.

This site management plan is divided into four main sections including this introduction, which describe the location, zoning, land acquisition, significance, management authority, and extent of public participation. Section two describes the current condition of natural resources existing in the preserve; section three discusses the historic, existing and proposed use of the property; and finally section four presents the set of goals, and objectives of the plan and describes the management actions needed to meet those goals and objectives.

1.1 Purpose of the Project and Scope of the Plan

The purpose of the project is to manage the environmentally sensitive lands in the Railhead Scrub Preserve for the preservation of some of Collier County's most endangered habitats. Those lands are important for the long term survival of endemic and listed species, protect water resources and enhance local ecological awareness. The project site will be managed for conservation, protection and enhancement of natural resources and for public outdoor recreation that is compatible with conservation, protection and enhancement of the site.

The scope of this plan is to provide management direction for the Railhead Scrub Preserve by identifying the goals and objectives necessary to eliminate or minimize any threats to the resource base and integrity of the site, and to identify management actions to achieve those goals and objectives. Key management objectives include, in order of priority:

- Removal and exclusion of invasive exotic plants
- Securing boundaries to eliminate trespass by ORVs
- Removal of solid waste
- Application of prescribed fire to mimic natural fire frequency in fire dependent communities
- Wildlife management, including surveys and habitat management to benefit wildlife
- Restoration of damage caused by ORV use on the site
- Promote maximum habitat diversity

Acquisition and management of this site for conservation purposes and passive public recreation furthers key Collier County Comprehensive Growth Management Plan directives in the Conservation and Coastal Management Element, including:

- Goal 1 Plan for protection, conservation and appropriate use of natural resources
- Goal 6 Identify, protect, conserve and appropriately use native vegetation and communities and wildlife habitat
- Goal 7 Protect and conserve fisheries and wildlife, with emphasis on listed species known to inhabit a site.

The current, and future, land use designation is Industrial; however, Conservation Collier lands are considered similar to Essential Services in the Land Development Code (Section 2.01.03) and conservation uses on acquired lands are permitted in all zoning districts. A protection in the Conservation Collier Ordinance (2002-63, Section 14.7) permanently extinguishes development rights on a parcel once purchased under the Conservation Collier Program. These actions were taken to avoid the need for and cost of rezoning individual properties.

Should funds be provided from any State funding program, all literature associated with the site shall identify the funding source, advertise the site as publicly owned and operated as a natural conservation area.

This management plan is a working document that establishes the foundation for the ten-year management plan, which is submitted to the Collier Board of County Commissioners for its approval. Upon approval, this plan shall replace the interim management plan prepared by the Collier County Environmental Services Department in September, 2004. No use, infrastructure, or improvement shall be permitted on any property acquired or managed under the Conservation Collier Program that is inconsistent with the purposes of the program or that is not provided by an approved management plan for the property.

The plan is intended to be in compliance with the State Lands Management Plan, adopted March 17, 1981 by the Board of Trustees of the Internal Improvement Trust Fund and considering

balanced public utilization, specific agency statutory authority, and other legislative or executive constraints.

All development and resource alteration encompassed in this plan are subject to the granting of appropriate permits, development plan approvals, easements, licenses, and other required legal instruments. Approval of the management plan does not constitute an exemption from complying with the appropriate local, state, or federal permitting agencies.

1.2 Regional Significance of the Railhead Preserve

Collier County has approximately 64% of its area (more than 867,000 acres) protected in conservation areas (Figure 1). Despite this vast acreage of protected land, Collier County has lost most of its xeric upland habitats. Most preserve areas are dominated by wetlands or mesic uplands. Xeric habitats such as scrubby flatwoods and scrub have always been rare in Collier County. The Vegetation Map of South Florida by Davis (1943) shows only about 2,217 acres of "scrub" in the county (Figure 2), although he seems to have not mapped some areas, including Railhead Scrub.

Because of its high elevation, scrub is well suited for development. Most of the scrub and scrubby flatwoods of Collier County have been developed. Less than 200 acres are protected in the Rookery Bay National Estuarine Research Reserve. Rookery Bay and Railhead Scrub contain the last significant fragments of xeric uplands in the county.

Xeric uplands in Collier County contain several species of rare plants and animals, including showy dawnflower (*Stylisma abdita*), Lakela's pinweed (*Lechea lakelae*), and gopher tortoises (*Gopherus polyphemus*). Protection and management of their habitat is critical to their long-term existence not only in Collier County, but globally.

1.3 Land Acquisition

In November, 2002, the voters of Collier County approved the referendum that created Conservation Collier, intended to pay for a conservation land buying program for environmentally sensitive land (Appendix 1: Ordinance 2002-63). America's Business Park was purchased by Conservation Collier on September 10, 2004 and renamed Railhead Scrub Preserve. A site assessment to determine compliance with the initial screening criteria was conducted in 2003. Table 1 below summarizes relevant acquisition benchmarks.

Table 1: Acquisition History and Status for Railhead Scrub Preserve			
Year	Benchmark		
2003	Appraisal and Assessment to Determine Compliance with Initial Screening Criteria, including Biological and Hydrological Characteristics		
2004	Railhead Scrub Preserve property purchased by Conservation Collier		

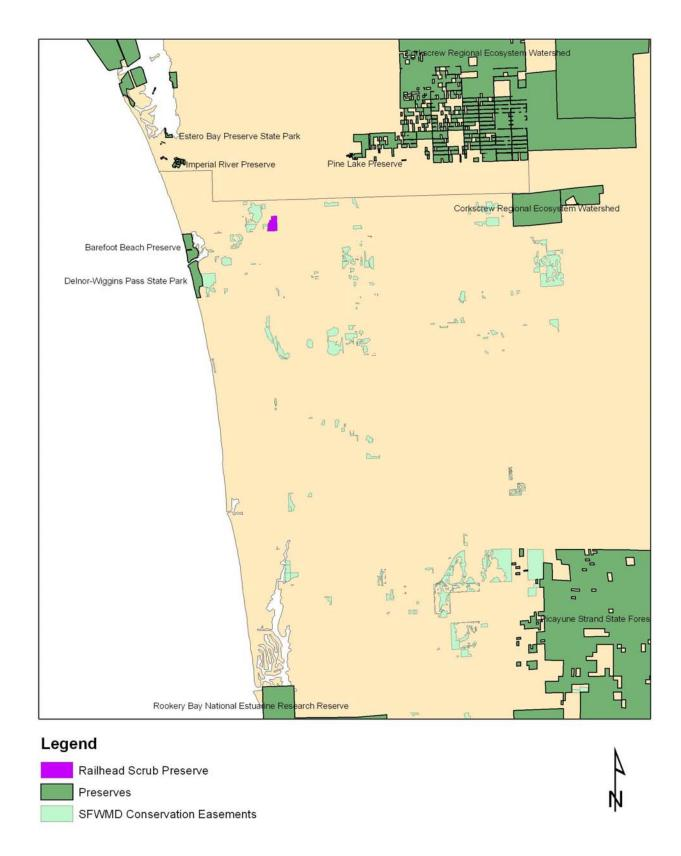


Figure 1: Natural Preserves and Designated Water Resources Existing in Collier County

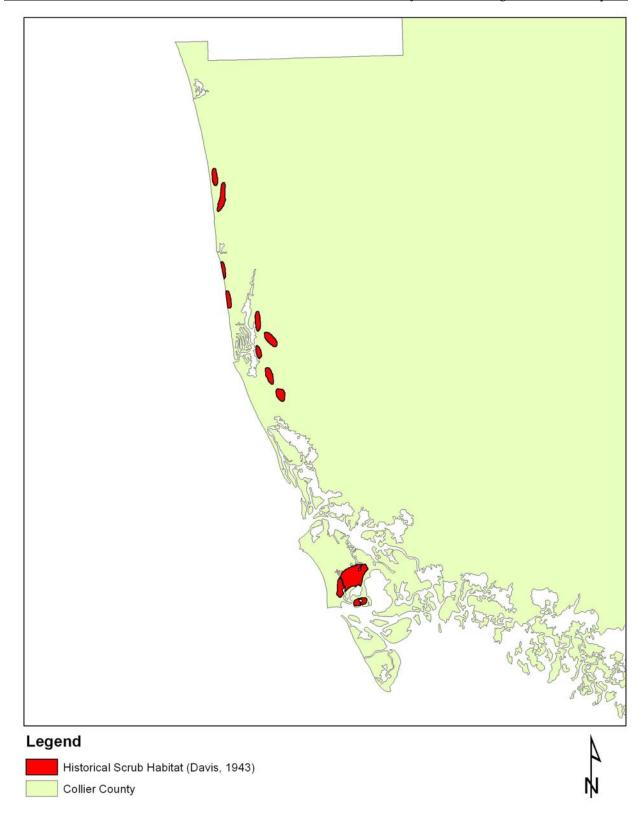


Figure 2: Previous Distribution of Scrub Habitat in Collier County

1.4 Nearby Public Lands and Designated Water Resources

The closest preserve to Railhead Scrub is Barefoot Beach Preserve, a coastal park 2.3 miles to the west. Other preserves, in order of increasing distance, are in Table 2. Figure 2 shows the locations of these preserves. Many areas identified as South Florida Water Management District Conservation Easements are very close to Railhead Scrub. No nearby preserves contain xeric uplands (scrub or scrubby flatwoods). The closest preserve that does is Rookery Bay National Estuarine Research Reserve 14 miles away.

Table 2: Public Lands and Designated Water Resources Located near the Railhead Scrub				
Preserve				
Preserve	Distance (miles)	Direction	Type	
Barefoot Beach Preserve	2.3	W	Collier County	
Delnor-Wiggins Pass State Park	2.4	SW	State	
Corkscrew Regional Ecosystem				
Watershed	2.9	Е	State	
Imperial River Preserve	3.2	E and NE	Lee County	
Pine Lake Preserve	3.3	NE	Lee County	
Estero Bay State Buffer Preserve	3.7	NW	State	
Picayune Strand State Forest	12.7	SE	State	
Rookery Bay National Estuarine				
Research Reserve	14.0	S	National	

1.5 Management Authority

Lands acquired with Conservation Collier funds are titled to "COLLIER COUNTY, a political subdivision of the State of Florida, by and through its Conservation Collier Program." The Board of County Commissioners of Collier County established the Conservation Collier Program to implement the program and to manage acquired lands. As such, Conservation Collier holds management authority for the Railhead Scrub Preserve. Collier County Parks and Recreation Department may participate in site management in the future, as defined though an Interdepartmental Management Agreement

1.6 Public Involvement

Neighborhood involvement will be supported by meetings with the community organized by the County. Meeting topics may include proposed uses, management actions, progress reports, and implementation of site management activities. Staff will seek to coordinate management actions, such as exotic plant removal and prescribed fire with owners of any adjoining preserve lands.

2.0 Natural and Cultural Resources

This section briefly describes the existing conditions at the Railhead Scrub Preserve. It includes general descriptions of the natural and cultural resources of the preserve given particularly attention to the issues that are particularly relevant for conservation. A general view of the Preserve is included in Figure 3.

2.1 Physiography

The Railhead Scrub Preserve lies within the Gulf Coastal Lowlands physiographic province, characterized by low elevations and poor drainage. The landforms that make up these coastal lowlands include coastal and sand dune ridges and relict spits and bars with intervening coast-parallel valleys consisting of poorly drained swampy areas with little recharge. Relic coastal dune ridges are the most prominent geographic feature in the general vicinity of this site.

2.1.1 Topography and Geomorphology

The site is located in the Southwestern Slope region of the South Florida Water Management District. According to the Bonita Springs, Florida USGS 7.5 Minute Topographic Quadrangle, the topography of the area is relatively flat with an average elevation of 15 feet above sea level and slopes gently westward toward the Gulf of Mexico. Surface water percolates directly into the uncovered ground or will collect in natural depressions and man made ponds on adjacent properties.

2.1.2 Geology

The geology of northern Collier County, where the Railhead Preserve is located, is characterized by complex sequences of interbeded sands, clays, and limestones. Closest to the surface is the Holocene aged Pamlico Sand Formation, approximately 10 feet thick and composed primarily of unconsolidated quartz sand and some silt. The Pamlico Sand unconformably overlies the Pleistocene aged Fort Thompson and Caloosahatchee Formations, which vary from a few feet to more than 20 feet in thickness and are characterized by shelly and sandy limestones with vugs and solution cavities (Miller, 1986).

Further below are the Ochopee and Buckingham Members of the Pliocene aged Tamiami Formation, which is at least 200 feet thick in the surrounding areas (Oaks and Dunbar, 1974). The Ochopee Limestone unconformably overlies the Buckingham Limestone and/or the equivalent Cape Coral Clay. This unconformity marks the bottom of the surficial aquifer separating it from the brackish underlying aquifer below. Then the Hawthorn Formation, rich in phosphate and other heavy minerals (Scott, 1988), overlies the Oligocene age Suwannee Limestone and Eocene age Ocala Limestone that form the Floridan Aquifer System in Southwestern Florida.

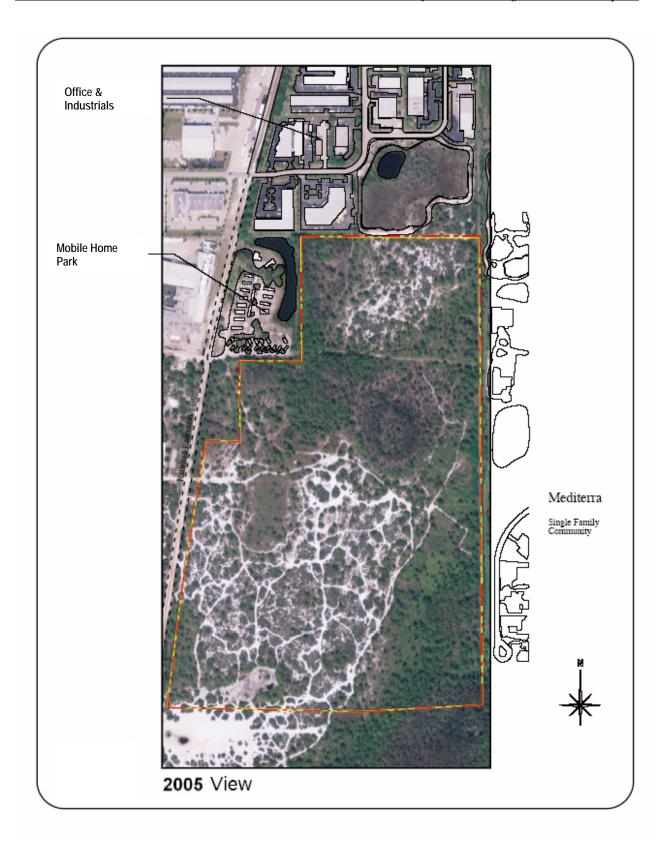


Figure 3: General View of the Railhead Scrub Preserve showing Existing Conditions

2.1.3 Soils

According to the Soil Survey of Collier County Area, Florida, soils mapped at the Railhead Scrub Preserve include (in descending order by extent) Satellite fine sand, Basinger fine sand, Riviera fine sand, and Immokalee fine sand (Figure 4). The areas mapped as Satellite fine sand units are situated on low-lying coastal ridges and correspond to the xeric uplands habitat located at the site. Basinger and Riviera fine sands are hydric soils typical of slightly depressional drainage-ways with poorly defined outlets such as flats and sloughs. Areas mapped as Immokalee fine sand units are associated with pine flatwoods habitats.

2.1.4 Hydrology/Water Management

Near the surface, the aquifer is highly permeable and the groundwater flows toward the west. However, permeability decreases downward from a porous limestone into poorly indurated sandstone cemented by micrite. The aquifer grades from freshwater downward into brackish water due to the proximity of the Gulf of Mexico to the west and the water in the intermediate aquifer made primarily of Miocene aged sediments is brackish. Below that, the Hawthorne formation typically marks the upper boundary of the Floridan aquifer, which is contained within the underlying Oligocene age Suwannee Limestone.

Groundwater levels have gone down during the recent decades due to regional scale drainage and water management for development purposes. This trend may be very difficult to control and will gradually reduce the extent of the preserve that floods during the summer months and reduce the period of time the preserve wetlands are flooded during the year.

2.2 Climate

The Railhead Scrub Preserve is located in an area of Florida where humid subtropical and tropical savanna climatic patterns overlap, with temperatures moderated by winds from the Gulf of Mexico and the Atlantic Ocean. Sharply delineated wet and dry seasons and average monthly temperatures greater than 64 ° Fahrenheit characterize a tropical savanna climate. Monthly rainfalls may exceed ten inches during the wet season. On the other hand, humid subtropical climates typically show less extreme rainfall fluctuations between wet and dry seasons and average monthly temperatures is less than 64° Fahrenheit in some months.

The average annual temperature for the coastal portion of Collier County is approximately 75° Fahrenheit. The warmest months are usually July and August. The humidity is high during these months but frequent afternoon thunderstorms prevent excessively high temperatures.

Two-thirds of the annual rainfall occurs in the wet season from May to October. Thunderstorms are frequent during the wet season occurring every two out of three days between June and September. Rainfall records for the area indicate that there is not significant variation in the annual rainfall throughout much of the county; however, large variations often occur during a single year. The hurricane season extends from June through November with peak activity occurring in September and October when ocean temperatures are highest.

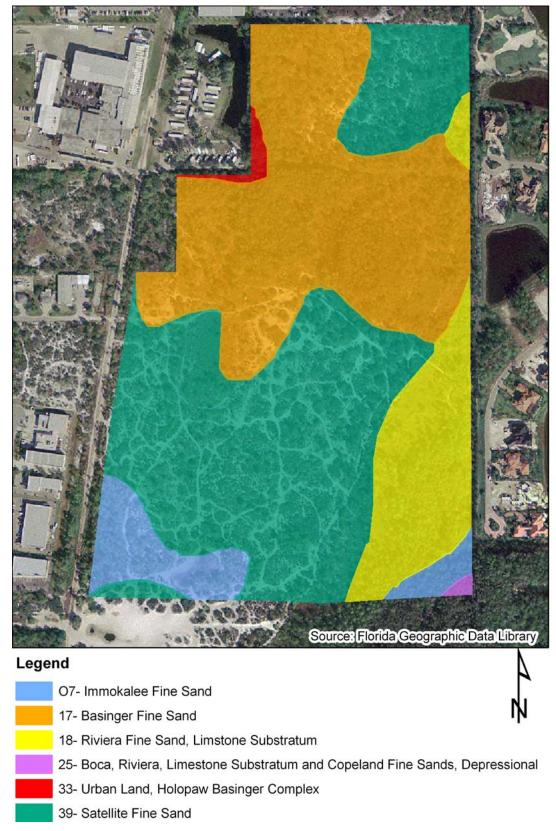


Figure 4: Soil Units at the Railhead Scrub Preserve

2.3 Natural Communities

Following the vegetation classification scheme of FNAI and FDNR (1990), four natural community types, as well as disturbed areas, exist at Railhead Scrub. Historical aerial photos from 1952, 1962, and 1980 were georeferenced and examined to understand historical vegetation types and changes in the last 54 years. Each plant community on the site is discussed below. The description of each by FNAI & FDNR (1990) is provided first. Note that these descriptions are for the ecosystem on a state-wide level, so some species may not be present throughout the range of the community, including Collier County. Site specific history and conditions for each community are then discussed and a summary of relevant information is included in Table 3 below. The distribution of these natural communities in the Railhead Scrub Preserve is depeicted in Figure 5.

Table 3: Summary of Natural Communities in the Railhead Scrub Preserve					
FNAI Natural Community Type	# Acres	% of Area	Global Rank	State 1	Comments
				Rank	
Xeric Uplands	38.8	48.6	G2-G3	S2-S3	
Mesic Flatwoods	32.0	40.1	G4	S4	
Dome Swamp	5.5	6.9	G4	S4	
Depression Marsh	0.5	0.6	G4	S4	Most examples are very small and
					unmapped

G2: Imperiled globally because of rarity (6 to 20 occurrences or less than 3000 individuals) or because of vulnerability to extinction due to some natural or man-made factor;

2.3.1 Scrub/Scrubby Flatwoods

The xeric upland ecosystem at Railhead Scrub is intermediate between scrub and scrubby flatwoods. The descriptions of each of these ecosystems by FNAI & FDNR (1990) are provided below, followed by a site-specific discussion of the habitat at Railhead Scrub Preserve.

As described by FNAI & FDNR (1990) "Scrub occurs in many forms, but is often characterized as a closed to open canopy forest of sand pines with dense clumps or vast thickets of scrub oaks and other shrubs dominating the understory. The ground cover is generally very sparse, being dominated by ground lichens or, rarely, herbs. Open patches of barren sand are common. Where the overstory of sand pines is widely scattered or absent altogether, the understory and barren sands are exposed to more intense sunlight. Typical plants include sand pine, sand live oak, myrtle oak, Chapman's oak, scrub oak, saw palmetto, rosemary, rusty lyonia, ground lichens,

-

G3: Either very rare and local throughout its range (21-100 occurrences or less than 10,0000 individuals) or found locally in a restricted range or vulnerable to extinction from other factors;

G4: Apparently secure globally (may be rare in parts of range);

S2: Critically Imperiled in Florida; S3: Imperiled in Florida; S4: Apparently secure in Florida (may be rare in parts of range).

¹ FNAI definition at the State level parallels global element rank: substitute "S" for "G" in above global ranks, and "in Florida" for "globally" in above global rank definitions.

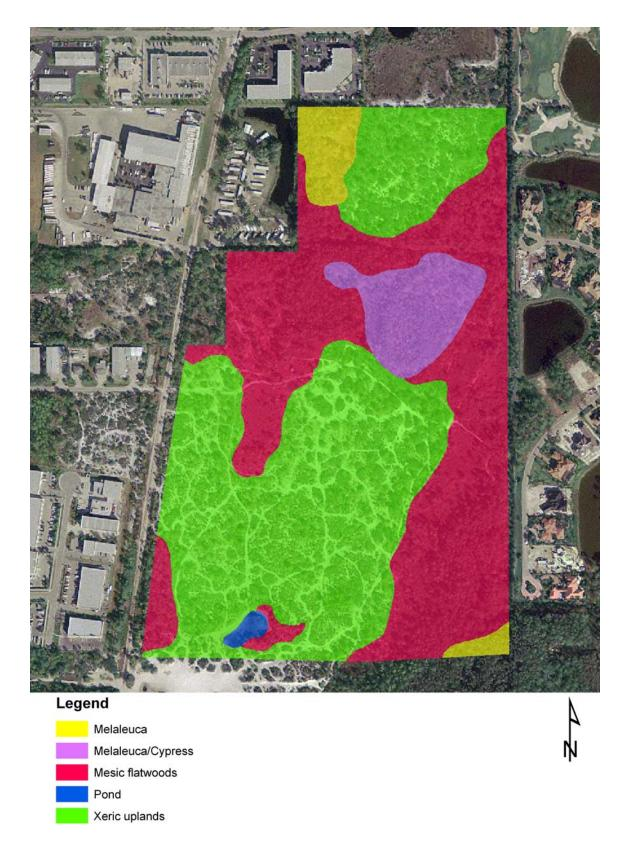


Figure 5: Distribution of Main Natural Communities in the Railhead Scrub Preserve

scrub hickory, scrub palmetto, hog plum, silk bay, beak rush, milk peas, and stagger bush. Typical animals include red widow spider, scrub wolf spider, oak toad, Florida scrub lizard, blue-tailed mole skink, sand skink, sixlined racerunner, coachwhip, ground dove, scrub jay, loggerhead shrike, yellow-rumped warbler, rufous-sided towhee, Florida mouse, and spotted skunk. Scrubs of the Lake Wales Ridge are notable for the large number of narrowly endemic plants and animals that occur in them."

"Scrub occurs on sand ridges along former shorelines. Some of the sand ridges originated as wind-deposited dunes, others as wave-washed sand bars. Some Scrub soils are composed of well-washed, deep sands that are brilliant white at the surface; some Scrubs occur on yellow sands. The loose sands drain rapidly, creating very xeric conditions for which the plants appear to have evolved several water conservation strategies."

"Scrub is essentially a fire maintained community. Ground vegetation is extremely sparse and leaf fall is minimal, thus reducing the chance of frequent ground fires. As the sand pines mature, however, they retain most of their branches and build up large fuel supplies in their crowns. When a fire does occur, this fuel supply, in combination with the resinous needles and high stand density, ensures a hot, fast burning fire. Such fires allow for the regeneration of the Scrub community which might otherwise succeed to Xeric Hammock. The minerals in the vegetation are deposited on the bare sand as ashes, and the heat of the fire generally facilitates the release of pine seeds. As discerned from the life histories of the dominant plants, scrub probably burns catastrophically once every 20 to 80 years or longer."

"Scrub is associated with and often grades into Sandhill, Scrubby Flatwoods, Coastal Strand, and Xeric Hammock. Some Xeric Hammocks are advanced successional stages of Scrub, making intermediate stages difficult to classify. Scrub occurs almost exclusively in Florida, although coastal scrubs extend into adjacent Alabama and Georgia."

As described by FNAI & FDNR (1990) "Scrubby Flatwoods are characterized as an open canopy forest of widely scattered pine trees with a sparse shrubby understory and numerous areas of barren white sand. The vegetation is a combination of Scrub and Mesic Flatwoods species; Scrubby Flatwoods often occupy broad transitions or ecotones between these communities. Typical plants include longleaf pine, slash pine, sand live oak, Chapman's oak, myrtle oak, scrub oak, saw palmetto, staggerbush, wiregrass, dwarf blueberry, gopher apple, rusty lyonia, tarflower, golden-aster, lichens, silkbay, garberia, huckleberry, goldenrod, runner oak, pinweeds, and frostweed."

"Scrubby Flatwoods generally occur intermingled with Mesic Flatwoods along slightly elevated relictual sandbars and dunes. The white sandy soil is several feet deep and drains rapidly. However, the water table is unlikely to be very deep. Scrubby Flatwoods normally do not flood even under extremely wet conditions. Temperatures and humidities of air and soil in Scrubby Flatwoods fluctuate substantially more than in most other communities because the scattered overstory, sparse understory, and barren sands of Scrubby Flatwoods do not ameliorate daily and seasonal changes very well."

"Although the elevated, deeper sandy soils of scrubby flatwoods engender a drier environment than the surrounding mesic flatwoods, the general sparsity of ground vegetation and the greater proportion of relatively incombustible scrub-oak leaf litter reduces the frequency of naturally occurring fires. Only after a long absence of fire and during periods of drought does the leaf litter become sufficiently combustible and concentrated enough to support an ecological burn. Several species of plants in Scrubby Flatwoods are typical scrub plants which endure only when long intervals between fires occur. Thus, a periodicity of approximately 8 to 25 years between fires appears to be natural for this community."

"Scrubby Flatwoods are associated with and often grade into Mesic Flatwoods, Scrub, Dry Prairie or Sandhills. This community is essentially a Mesic Flatwoods with a Scrub understory."

At Railhead Scrub Preserve, the xeric uplands are intermediate between scrub and scrubby flatwoods, as defined by FNAI & FDNR (1990). These two communities are closely related and can be found in association along elevational gradients, with scrub occupying higher elevations. At Railhead Scrub Preserve the xeric uplands do not develop into classic scrub as is found on Florida's high sand ridges, such as the Lake Wales Ridge or the Atlantic Coastal Ridge. The sands at Railhead, while well drained, are very close to the water table at the peak of the summer wet season. Because of this, south Florida slash pine (*Pinus elliottii* var. *densa*) is present at Railhead Scrub Preserve instead of sand pine (*Pinus clausa*), and some mesic flatwoods species are present in the herb layer (e.g. *Lachnocaulon anceps*). Some of the higher elevations at Railhead Scrub Preserve lack these mesic flatwoods species, and are more closely approach the composition of scrub flora, except for the absence of sand pine. The xeric uplands at Railhead Scrub Preserve are typical of ecosystems that have been classified as "scrub" in much of Collier County.

There are two distinct areas of this habitat, a large section covering much of the southern half of the property and a smaller area covering the northern end. The vegetation in both of the areas is similar.

Aerial photographs from 1952 show that conditions in the site's xeric uplands have become much denser in the past 54 years. A continuous density increase as seen on a series of aerials since 1952 indicates that no fires have burned this ecosystem during this period. Fires appear to have burned adjacent mesic flatwoods during this same period, but probably could not burn the xeric uplands because of trails and open sand areas, and probably insufficient winds and fire intensity to carry a fire through this ecosystem. Despite the lack of fire, xeric uplands at Railhead Scrub Preserve are in fairly good condition. It is free of exotic pest plants and there are many areas of open sand and little organic accumulation. Pine stumps scattered throughout the xeric uplands provide evidence of past logging activities.

2.3.2 Mesic Flatwoods

As described by FNAI & FDNR (1990) "Mesic Flatwoods are characterized as an open canopy forest of widely spaced pine trees with little or no understory but a dense ground cover of herbs and shrubs. Several variations of Mesic Flatwoods are recognized, the most common associations being longleaf pine - wiregrass - runner oak and slash pine - gallberry - saw palmetto. Other typical plants include: St. Johns-wort, dwarf huckleberry, fetterbush, dwarf wax

myrtle, stagger bush, blueberry, gopher apple, tar flower, bog buttons, blackroot, false foxglove, white-topped aster, yellow-eyed grass, and cutthroat grass. Typical animals of Mesic Flatwoods include: oak toad, little grass frog, narrowmouth toad, black racer, red rat snake, southeastern kestrel, brown-headed nuthatch, pine warbler, Bachman's sparrow, cotton rat, cotton mouse, black bear, raccoon, gray fox, bobcat, and white-tailed deer."

"Mesic Flatwoods occur on relatively flat, moderately to poorly drained terrain. The soils typically consist of 1-3 feet of acidic sands generally overlying an organic hardpan or clayey subsoil. The hardpan substantially reduces the percolation of water below and above its surface. During the rainy seasons, water frequently stands on the hardpan's surface and briefly inundates much of the flatwoods; while during the drier seasons, ground water is unobtainable for many plants whose roots fail to penetrate the hardpan. Thus, many plants are under the stress of water saturation during the wet seasons and under the stress of dehydration during the dry seasons."

"Another important physical factor in Mesic Flatwoods is fire, which probably occurred every 1 to 8 years during pre-Columbian times. Nearly all plants and animals inhabiting this community are adapted to periodic fires; several species depend on fire for their continued existence. Without relatively frequent fires, Mesic Flatwoods succeed into hardwood-dominated forests whose closed canopy can essentially eliminate the ground cover herbs and shrubs. Additionally, the dense layer of litter that accumulates on unburned sites can eliminate the reproduction of pines which require a mineral soil substrate for proper germination. Thus, the integrity of the Mesic Flatwoods community is dependent on periodic fires. However, fires that are too frequent or too hot would eliminate pine recruitment and eventually transform Mesic Flatwoods into Dry Prairie."

Mesic flatwoods occur in several portions of the property, most notably from the southeastern corner and north along the eastern edge, embedded in the southern section of xeric uplands in the center of the property, and west of the cypress dome. Inspection of 1952 and 1962 aerial photographs (see Figure 6) do not conclusively reveal historical vegetation types in areas now occupied by mesic flatwoods. Most flatwoods areas on the site (excepting that south of the cypress dome) occurred between xeric uplands and wetlands (marshes or cypress dome - i.e., occurring on slopes intermediate between xeric and hydric plant communities). The photos show mostly treeless areas and very uniform vegetation. The most likely scenario, based on current conditions, is that a saw palmetto (*Serenoa repens*) dominated flatwoods community, probably with slash pines in the canopy, dominated the slope between uplands and wetlands. Saw palmetto often forms dense stands in such areas, which do not burn frequently because of their proximity to tow communities which burn very infrequently. Logging activities before 1952 probably removed most slash pines, leaving only a few scattered seed trees. Pine stumps observed in the xeric uplands provide evidence of past logging, even though no logging roads were seen on historical aerials.

Mesic flatwoods are now quite variable on the property. The flatwoods in the center of the property, surrounded by xeric uplands on three sides and a cypress dome/melaleuca (*Melaleuca quinquenervia*) forest on the north is in very good condition. The area seems to have experienced some localized fires, as evidence by burn scars and the understory conditions, which have kept the height and cover of understory saw palmettos and hardwoods low. The herb layer is diverse and




Figure 6: Historical Aerial Photographs

Other flatwoods areas on the property, those that occur on slopes, consist of a very dense saw palmetto understory reaching 5-10 feet tall, and almost no herbaceous layer. Brazilian-pepper and melaleuca have invaded some spots, forming dense stands. Virtually no herbaceous layer of forbs and graminoids exists.

2.3.3 Dome Swamp

As described by FNAI & FDNR (1990) "Dome Swamps are characterized as shallow, forested, usually circular depressions that generally present a domed profile because smaller trees grow in the shallower waters at the outer edge, while bigger trees grow in the deeper water in the interior. Pond cypress, swamp tupelo, and slash pine are common plants. Other typical plants include red maple, dahoon holly, swamp bay, sweetbay, loblolly bay, pond apple, Virginia willow, fetterbush, chain fern, netted chain fern, poison ivy, laurel greenbrier, Spanish moss, wild pine, royal fern, cinnamon fern, coastal plain willow, maidencane, orchids, wax myrtle, swamp titi, St. John's wort, sawgrass, lizard's tail, swamp primrose, water hyssop, redroot, sphagnum moss, floating heart, buttonbush, arum, and fire flag. Typical animals include flatwoods salamander, mole salamander, dwarf salamander, oak toad, southern cricket frog, pinewoods treefrog, little grass frog, narrowmouth toad, alligator, snapping turtle, striped mud turtle, mud turtle, eastern mud snake, cottonmouth, woodstork, wood duck, swallow-tailed kite, barred owl, pileated woodpecker, great-crested flycatcher, prothonotory warbler, and rusty blackbird."

"Dome Swamps typically develop in sandy flatwoods and in karst areas where sand has slumped around or over a sinkhole, creating a conical depression. Soils are composed of peat, which becomes thickest toward the center of the dome, and are generally underlain with acidic sands and then limestone, although other subsoils may also occur. Some domes have a clay lens that helps retain water levels."

"Dome Swamps often derive much of their water through runoff from surrounding uplands, but they may also be connected with underground channels, in which case subterranean flows would dominate the hydrological regime. Dome Swamps generally function as reservoirs that recharge the aquifer when adjacent water tables drop during drought periods. The normal hydroperiod for Dome Swamps is 200 to 300 days per year with water being deepest and remaining longest near the center of the dome."

"Fire is essential for the maintenance of a cypress dome community. Without periodic fires, hardwood invasion and peat accumulation would convert the dome to Bottomland Forest or Bog. Dome Swamps dominated by bays are close to this transition. Fire frequency is greatest at the periphery of the dome and least in the interior where long hydroperiods and deep peat maintain high moisture levels for most of the year. The normal fire cycle might be as short as 3 to 5 years along the outer edge and as long as 100 to 150 years towards the center. The profile of a Dome Swamp (i.e., smaller trees at the periphery and largest trees near the center) is largely attributable to this fire regime. The shorter hydroperiods along the periphery permit fires to burn into the edge more often, occasionally killing the outer trees. Cypress is very tolerant of light surface fires, but muck fires burning into the peat can kill them, lower the ground surface, and transform a dome into a pond."

"Dome Swamps may have a Depression Marsh or pond in their center, creating a doughnut appearance when viewed from above. Dome Swamps typically grade into Wet Prairie or Marl Prairie around the periphery, but they may also be bordered by Bottomland Forest or Swale. The species composition of Dome Swamps frequently overlaps with Strand Swamp, Wet Flatwoods, Basin Swamp, Baygall, Floodplain Swamp, and Freshwater Tidal Swamp."

"Normal hydroperiods must be maintained. Somewhat deeper than normal water levels are not likely to do much harm, but extended hydroperiods will limit tree growth and prevent reproduction. Shortened hydroperiods will permit the invasion of mesophytic species, which will change the character of the understory and eventually allow hardwoods to replace cypress. Dome Swamps may also be degraded by pollution and the invasion of exotic plants."

A heavily disturbed cypress dome is in the center of the property. Inspection of 1952 and 1962 aerials show that the dome was historically about 0.9 acres. It was ringed with depression marsh and probably a fringe of saw palmetto against xeric uplands. This dome is now dominated by a dense canopy and understory of melaleuca. The melaleuca invasion probably occurred as the result of drainage and fire suppression. Grazing, once common in such habitats in Collier County, may have also occurred here. Few native plant species persist in this habitat. Even pond cypress (*Taxodium ascendens*) densities are very low with only a few large canopy trees.

2.3.4 Depression Marsh

As described by FNAI & FDNR (1990), "Depression Marsh is characterized as a shallow, usually rounded depression in sand substrate with herbaceous vegetation often in concentric bands. Depression Marshes are similar in vegetation and physical features to, but are generally smaller than, Basin Marshes. Typical plants include St. John's wort, spikerush, yellow-eyed grass, chain fern, willows, maidencane, wax myrtle, swamp primrose, bloodroot, buttonbush, fire flag, pickerelweed, arrowheads, and bladderwort."

"Larger and more permanent Depression Marshes may have many of the same plants and animals listed as typical of Basin Marshes. However, because of their isolation and small size, many Depression Marshes support a very different assemblage of species than that found in larger, more permanent wetlands. Depression Marshes are considered extremely important in providing breeding or foraging habitat for such species as the flatwoods salamander, mole salamander, tiger salamander, dwarf salamander, striped newt, oak toad, cricket frog, pinewoods treefrog, barking treefrog, squirrel treefrog, little grass frog, southern chorus frog, ornate chorus frog, narrowmouth toad, eastern spadefoot toad, gopher frog, white ibis, wood stork and sandhill crane. Depression Marshes occurring as isolated wetlands within larger upland ecosystems are of critical importance to many additional wetland and upland animals."

"Depression Marshes are typical of karst regions where sand has slumped around or over a sinkhole and thereby created a conical depression subsequently filled by direct rain fall, runoff, or seepage from surrounding uplands. The substrate is usually acid sand with deepening peat toward the center. Some depressions may have developed or be maintained by a subsurface hardpan. Hydrological conditions vary, with most Depression Marshes drying in most years. Hydroperiods range widely from as few as 50 days or less to more than 200 days per year."

"Fire is important to maintaining this community type by restricting invasion of shrubs and trees and the formation of peat. Fire frequency is often greatest around the periphery of the marsh and least toward the center. A severe peat fire can lower the ground surface and create a pond at the center of the marsh."

"Depression Marshes are often associated with and grade into Wet Prairie, Seepage Slope, Wet Flatwoods, Mesic Flatwoods, Dome Swamp or Bog. They also may occur in association with various types of lakes, such as Sandhill Lake or Flatwoods Lake."

"Depression Marshes are threatened by drainage, agriculture, pollution, fire suppression, and invasion of exotic species. Depression Marshes may be filled and converted to other uses. A regional lowering of the water table as a result of overuse may eliminate many Depression Marshes."

Large depression marshes formerly occurred at the northwest and southeast corners of Railhead scrub, as well as surrounding the cypress dome and at the south edge of the property. These are now primarily dominated by melaleuca. Several, mostly very small (<0.1 acre) depression marshes are the only ones with native plant species, including marsh fern (*Blechum pyramidatum*), bloodroot (*Lachnanthes caroliana*), giant whitetop (*Rhynchospora latifolia*), and Virginia chain fern (*Woodwardia virginica*). Melaleuca is invading some of these small marshes. The 1952 aerial photography of the property shows that the depression marsh along the southern property line, was connected hydrologically to the west, probably only during peak summer water levels, to a large marsh to the west which ended at the southwest corner of the site. This marsh along the south edge has been used for many years by off road vehicle riders and is now almost completely devoid of vegetation and forms a small pond when water levels are high. Larger depression marshes at the southeast corner, the northwest corner, and around the cypress dome are now dominated by dense stands of melaleuca.

2.4 Native Plant and Animal Species

The approximate 80-acre Railhead Scrub Preserve comprises a large area of xeric uplands dominated by xeric oaks and saw-palmetto that, along with pine flatwoods communities, wetland communities dominated by melaleuca, seasonal ponds, and small areas of herbaceous wetland, provides habitat for resident and migratory species of animals that typically uses such habitats.

Three hundred and four (304) plant species have been recorded at Railhead Scrub (Appendix 2). Data has been collected by Bradley in 2006 (one spring and one summer visit) and by Jim Burch in 1990, 1991, and 1994. Of these 304 species, 252 (82.9%) are native to the site and 52 are exotic (17.1%). None is southern Florida endemic. Eighty one (81) families are represented, with the most species in the grass family (Poaceae) with 48 taxa, the sunflower family (Asteraceae) with 36 taxa, the sedge family (Cyperaceae) with 34 taxa, and the pea family (Fabaceae) with 18 taxa. There are 175 dicots, 114 monocots, 13 ferns and fern allies, and 2 gymnosperms.

Due to the dearth of specific surveys for the occurrence of animal species (in contrast to plants) and the lack of on-site staffing, little is recorded for actual occurrences of animals at the Preserve. Occurrences of fauna at the Preserve are based on direct visual and aural observations by URS personnel during a site visits on May 11 - 12 and September 15 -16, 2006 of animals or

evidence of activity such as spoor, scat, or burrows, and from the site information available in documents such as:

- the site's initial criteria screening report,
- the property interim management plan,
- the Environmental Resource Permit (ERP) application;
- a report of a gopher tortoise survey conducted at the site in January 2005;
- bird observations by Collier County Environmental Services Department staff; and
- anecdotal information from persons with knowledge of the site.

Mammal species known to occur or individuals and/or evidence of activity directly observed within the Preserve include the Virginia opossum (*Didelphis virginiana*), eastern mole (*Scalopus aquaticus*), nine-banded armadillo (*Dasypus novemcinctus*), raccoon (*Procyon lotor*), feral domestic dog (*Canis familiaris*), gray fox (*Urocyon cinereoargenteus*), white-tailed deer (*Odocoileus virginianus*), eastern cottontail (*Sylvilagus floridanus*), marsh rabbit (*Sylvilagus palustris*), eastern gray squirrel (*Sciurus carolinensis*), and hispid cotton rat (*Sigmodon hispidus*). Tracks of an unidentified canid were observed on the sand trails present throughout the Preserve. The size and orientation of the tracks and characteristics of nearby scat are consistent with that of the coyote (*Canis latrans*) indicating that this canid may be present at the Preserve. In September 2006, an excavation that appeared to be an enlargement of an existing gopher tortoise burrow was observed in the scrubby flatwoods habitat in the northern portion of the Railhead Scrub. This excavation appeared to be large enough to accommodate an animal the size of a coyote and may have been enlarged to utilize as a coyote den site.

Bird species observed perching, foraging, or exhibiting nesting behavior at the preserve include the northern mockingbird (*Mimus polyglottos*), brown thrasher (*Toxostoma rufum*), eastern towhee (*Pipilo erythrophthalmus*), northern cardinal (*Cardinalis cardinalis*), shiny cowbird (*Molothrus bonariensis*), boat-tailed grackle (*Quiscalus major*), blue jay (*Cyanocitta cristata*), pine warbler (*Dendroica pinus*), blue-gray gnatcatcher (*Polioptila caerulea*), great crested flycatcher (*Myiarchus crinitus*) red-bellied woodpecker (*Melanerpes carolinus*), common nighthawk (*Chordeiles minor*), mourning dove (*Zenaida macroura*), common ground dove (*Columbina passerina*), belted kingfisher (*Ceryle alcyon*), Cooper's hawk (*Accipiter cooperii*), red-shouldered hawk (*Buteo lineatus*), and great egret (*Ardea alba*). In addition, several bird species were observed flying over the Preserve but were not observed utilizing the habitats within the Preserve, including red-winged blackbirds (*Agelaius phoeniceus*), fulvous whistlingducks (*Dendrocygna bicolor*), mottled ducks (*Anas fulvigula*), great blue herons (*Ardea herodias*), tricolor herons (*Egretta tricolor*), and white ibis (*Eudocimus albus*).

Bird observations by staff from the Collier County Environmental Services Department were conducted in 2004 and 2006. The lists for each campaign are included in Appendix 3 with 36 species documented in 2004 and 42 species in 2006. As many as 19 species are probable breeders at the Railhead Scrub Preserve site.

The Florida Breeding Bird Atlas lists 44 bird species that have been recorded as confirmed, probable, or possible breeding in the vicinity of the site (in the Bonita Springs USGS quadrangle) that may be present at The Railhead Scrub Preserve (Table 4). The Breeding Bird Atlas

documents breeding distributions of all bird species in Florida between 1986 and 1991. Some of these species may breed at the Railhead Scrub Preserve.

Table 4: Breeding bird species recorded in the Bonita Springs Quadrangle in the vicinity					
of the Railhead Scrub Preserve.					
Common Name	non Name Scientific Name Common Name		Scientific Name		
Least bittern	Ixobrychus exilis	Great Crested Flycatcher	Myiarchus crinitus		
Green Heron	Butorides virescens	Gray Kingbird	Tyrannus dominicensis		
Muscovy Duck	Cairina moschata	White-eyed Vireo	Vireo griseus		
Osprey	Pandion haliaetus	Black-whiskered Vireo	Vireo altiloquus		
Bald Eagle	Haliaeetus leucocephalus	Blue Jay	Cyanocitta cristata		
Cooper's Hawk	Accipiter cooperii	Florida Scrub-Jay	Aphelocoma coerulescens		
Northern Bobwhite	Colinus virginianus	Fish Crow	Corvus ossifragus		
Common Moorhen	Gallinula chloropus	Purple Martin	Progne subis		
Limpkin	Aramus guarauna	Tufted Titmouse	Baeolophis bicolor		
Killdeer	Charadrius vociferus	Carolina Wren	Thryothorus ludovicianus		
Least Tern	Sternula antillarum	Blue-gray Gnatcatcher	Polioptilia caerulea		
Rock Pigeon (Rock Dove)	Columba livia	Northern Mockingbird	Mimus polyglottos		
Mourning Dove	Zenaida macroura	Brown Thrasher	Toxostoma rufum		
Common Ground-Dove	Columbina passerina	European Starling	Sturnus vulgaris		
Eastern Screech-Owl	Megascops asio	Common Yellowthroat	Geothlypis trichas		
Barred Owl	Strix varia	Eastern Towhee	Pipilo erythrophthalmus		
Common Nighthawk	Chordeiles minor	Northern Cardinal	Cardinalis cardinalis		
Chuck-will's-widow	Caprimulgus carolinensis	Red-winged Blackbird	Agelaius phoeniceus		
Red-bellied Woodpecker	Melanerpes carolinus	Eastern Meadowlark	Sturnella magna		
Downy Woodpecker	Picoides pubescens	Common Grackle	Quiscalus quiscula		
Northern Flicker	Colaptes auratus	Boat-tailed Grackle	Quiscalus major		
Pileated Woodpecker	Dryocopus pileatus	House Sparrow	Passer domesticus		

Source: Florida Breeding Bird Atlas, www.wildflorida.org/bba

Reptile and amphibian species observed at the Preserve include the gopher tortoise (*Gopherus polyphemus*), brown anole (*Anolis sagrei*), six-lined racerunner (*Cnemidophorus sexlineatus*), southern black racer (*Coluber constrictor priapus*), green treefrog (*Hyla cinerea*), chorus frog (*Pseudacris nigrita*), and oak toad (*Bufo quercicus*).

Invertebrates observed during the May 2006 site visit include two butterfly species: the Gulf fritillary (*Agraulis vanillae*) and white peacock (*Anartia jatrophae*). An additional two butterfly species were identified at the Preserve in September 2006: the cloudless sulphur (*Phoebis sennae*) and the soldier (*Danius erismus*). Florida harvester ants (*Pogonomyrmex badius*) were common in the scrubby flatwoods habitat at the Preserve. Cicadas (Cicadidae) were prevalent in the scrubby flatwoods habitats at the Preserve. Ant lion (Myrmeleontidae) funnels and evidence of mole crickets (*Scapteriscus* spp.) in the form meandering raised ridges in the sand were prevalent in scrubby flatwoods habitat. Arachnids observed include the black-and-yellow argiope (*Argiope aurantia*) and an unidentified crab spider (Thomisidae).

Other wildlife species that have not been recorded undoubtedly occur at the Railhead Scrub Preserve. During the migration periods, transient bird species would be expected to utilize this

area for short periods of time. The developed character of the adjacent areas may inhibit transient use by many mammal, reptile, and amphibian species limiting the utilization of the Preserve to resident individuals or inhibit the dispersal of many species to and from the Preserve.

2.5 Listed Species

Official listing of rare and endangered species are produced at the federal level by the U.S. Fish and Wildlife Service and the National Marine Fisheries Service, and at the state level by the Florida Fish and Wildlife Conservation Commission and the Florida Department of Agriculture and Consumer Services. The Florida Natural Areas Inventory (FNAI) produces a list of rare and endangered species, and maintains a database of occurrences of these species in Florida. The Institute for Regional Conservation also ranks native plant species by conservation status in the 10 county area of South Florida.

2.5.1 Listed Plant Species

There are 10 plant species at Railhead Scrub that are listed by the Florida Department of Agriculture and Consumer Services (FDACS), five (5) as Endangered, four (4) as Threatened, and one (1) as Commercially Exploited. The Florida Natural Areas Inventory (FNAI) lists four (5) species as Imperiled to Rare in Florida. The Institute for Regional Conservation (IRC) lists four (4) species as Critically Imperiled in South Florida (Gann et al. 2002). There are no species listed as Endangered or Threatened by the U.S. Fish and Wildlife Service. In total there are thirteen (13) plants at Railhead Scrub that are listed by at least one of these groups (Table 5).

Table 5: Rare Plant Species at Railhead Scrub Preserve.					
Scientific Name	IRC	State	FNAI		
Asclepias curtissii	Curtiss' milkweed		Е	S3	
Chamaesyce cumulicola	Sand-dune spurge; Coastal dune sandmat		Е	S2	
Encyclia tampensis	Florida butterfly orchid		С		
Lechea cernua	Nodding pinweed		T	S3	
Lilium catesbyi	Cateby's lily		T		
Lipocarpha maculata	American halfchaff sedge	SF1			
Ophioglossum nudicaule	Slender adder's tongue	SF1			
Scleria ciliata var. curtissii	Curtiss' nutrush	SF1			
Stylisma abdita	Showy dawnflower	SF1	Е	S2S3	
Tillandsia balbisiana	Reflexed wild-pine, Northern needleleaf		Т		
Tillandsia fasciculata var. densispica	Stiff-leaved wild-pine, Cardinal airplant		Е		
Tillandsia flexuosa	Banded wild-pine, Twisted airplant		T	S3	
Tillandsia utriculata	Giant wild-pine, Giant airplant		Е		

E: Endangered, T: Threatened, C: Commercially Exploited, SF1: Critically Imperiled,

S2: Critically Imperiled, S3: Imperiled

One other rare plant that was reported for Railhead Scrub in the 2004 Interim Management Plan is fuzzy wuzzy airplant (*Tillandsia pruinosa*). The photo taken of this plant is a related, but common species, potbelly airplant (*Tillandsia paucifolia*). Fuzzy wuzzy airplant has not been confirmed to occur on the site, and is unlikely to be found there because it's preferred habitat,

strand swamp, does not exist on the property. Wild coco (*Eulophia alta*) was also reported as a listed species in the 2004 Interim Management Plan. This species is present on the site but is not listed as rare by any agency or organization – it is widespread and frequent in peninsular Florida. Jim Burch reported two additional species of rare plants, *Polygala polygama*, and *Digitaria filiformis* var. *dolichophylla*, which were not confirmed by the URS team during the site visits.

Many of the rare plant species are actually not particularly rare in Florida or in Collier County. The four *Tillandsia* species on the site, for example, are listed mainly because of the threat of infestation from an introduced weevil, the Mexican bromeliad weevil (*Metamasius callizona*). They are still quite common to abundant in most of South Florida. Each of the thirteen rare plant species is briefly described below.

Curtiss' Milkweed (Asclepias curtissii)

This herb is endemic to peninsular Florida where it has been recorded from 21 counties (Wunderlin and Hansen 2006). It is apparently extremely rare in Collier County where it has only been reported from two preserves - Railhead Scrub and Rookery Bay National Estuarine Research Reserve (IRC 2006). Jim Burch recorded this species at Railhead in xeric uplands in the early 1990s. It was recorded very rarely in xeric uplands on the site by Bradley.

Sand-dune spurge (Chamaesyce cumulicola)

This herb is endemic to Florida where it has been recorded from 12 counties (Wunderlin and Hansen 2006). In Collier County it has only been recorded from two preserves, Railhead Scrub and Rookery Bay National Estuarine Research Reserve (IRC 2006). It has also been recorded in the past from Marco Island and Horr Island, but may no longer exist in those places due to habitat destruction. In southwest Florida it has also been recorded from Cayo Costa State Park in Lee County. Jim Burch recorded this species at Railhead in xeric uplands in the early 1990s. Bradley observed a small population in disturbed sand just inside the gate opposite Sun Century Road.

Florida butterfly orchid (Encyclia tampensis)

This epiphytic orchid is common throughout peninsular Florida. It is endemic to Florida where it has been recorded in 32 counties. It has been found at most preserves in Collier and Lee counties. It is listed as Commercially Exploited by the State of Florida because poachers frequently collect it for its showy flowers. At Railhead Scrub it occurs in both xeric uplands and in the cypress dome. In xeric uplands sparse populations exist on some larger scrub oaks, especially sand live oak (*Quercus geminata*). In the cypress dome it was found to be rare on melaleuca (*Melaleuca quinquenervia*).

Nodding pinweed (Lechea cernua)

This subshrub is endemic to peninsular Florida. It has been recorded in 18 counties (Wunderlin and Hansen 2006), where it has declined due to development of scrub and xeric uplands other than Railhead Scrub. It has been recorded from a number of sites in Collier County, but only two preserves, Rookery Bay National Estuarine Research Reserve and Delnor Wiggins State Park (IRC 2006). While it was formerly known from Lee County, no populations are now known to exist there in preserves (it may still persist for now on private lands). This species is common in xeric uplands at Railhead Scrub.

Catesby's Lily (Lilium catesbyi)

This herb is endemic to the U.S. southeastern coastal plain and is found nearly throughout Florida (Wunderlin and Hansen 2006). It has been recorded in 50 counties (Wunderlin and Hansen 2006). In Collier County it has only been found at Railhead Scrub, Big Cypress National Preserve, Collier Seminole State Park, Florida Panther National Wildlife Refuge, and Picayune Strand State Forest. It was found at Railhead by Alexandra Sulecki in October 2006 in mesic flatwoods.

American halfchaff sedge (*Lipocarpha maculata*)

This small sedge is widespread in the eastern united States but is Critically Imperiled in South Florida (Gann et al. 2002). It has been recorded in 41 counties nearly throughout Florida, but in only three counties in South Florida – Collier, Lee, and Hendry. At Railhead scrub it was observed in disturbed ground on the edge of a trail by Bradley in 2006.

Slender adder's tongue (Ophioglossum nudicaule)

This small terrestrial fern is known from the southeastern United States to South America and the old world. It is Critically Imperiled in southern Florida (Gann et al. 2002). It has been recorded from 23 counties nearly throughout in Florida (Wunderlin & Hansen 2006). Prior to the discovery at Railhead Scrub by Bradley in 2006, it was previously extand in South Florida only at one site in Palm Beach County (Gann et al. 2002). It has never before been seen in Collier County. At Railhead Scrub it was found along the edges of a sandy trail next to disturbed flatwoods.

Curtiss' nutrush (Scleria ciliata var. curtissii)

This sedge is known from Florida, Georgia, and Cuba. In Florida it has been found in only four counties, three of them in South Florida (Gann et al. 2002) and is considered Critically Imperiled. In Collier County it was formerly known only from Marco Island where it was collected in 1966 and 1968. It was observed at Railhead Scrub in mesic flatwoods in the center of the site by Bradley in 2006.

Showy dawnflower (Stylisma abdita)

This tiny herb is endemic to peninsular Florida. It has been recorded in 10 counties (Wunderlin and Hansen 2006). It has been recorded in a number of scrub fragments in Collier and Lee counties in the past, but may only remain at a few in Collier because of development. All populations in Lee County have probably been destroyed. It is known from two preserves in southwest Florida, Railhead Scrub and Rookery Bay National Estuarine Research Reserve. It is otherwise absent from South Florida, with the closest populations in Highlands County (Gann et al. 2002, Wunderlin and Hansen 2006). This herb is rare in xeric uplands at Railhead Scrub. It is known from both the northern and southern portions of the site. Railhead Scrub is extremely important to the long-term existence of this species in South Florida.

Tillandsia spp.

Four species of wild pines have been found at Railhead Scrub, *T. balbisiana*, *T. fasciculata* var. *densispica*, *T. flexuosa*, and *T. utriculata*. All of these species except *T. flexuosa* are abundant throughout southern Florida. *T. flexuosa* is less common, but still frequent, especially in coastal

habitats. They are threatened by the introduced Mexican bromeliad weevil. *T. flexuosa* was recorded at Railhead Scrub by Jim Burch in the early 1990s, but has not been found by Bradley. The other three species are frequent at Railhead, often forming dense colonies in larger sand live oaks in xeric uplands. Both *T. balbisiana* and *T. fasciculata* var. *densispica* were also found to be rare in cypress dome.

Additional rare plant species may be found at Railhead Scrub following further field surveys. Confirmation of rare plant identifications should be made by a qualified botanist, such as Keith Bradley (The Institute for Regional Conservation), George Wilder (Florida Gulf Coast University), Richard P. Wunderlin (University of South Florida), or others.

2.5.2 Listed Animal Species

The Florida Natural Areas Inventory (FNAI) maintains a database of occurrences of rare, threatened, and endangered species in Florida. Within the Railhead Scrub Preserve, FNAI has documented the occurrence of the gopher tortoise (*Gopherus polyphemus*) (Appendix 4, FNAI Managed Area Tracking Record and Element Occurrence Summary). In addition, the FNAI database report indicated two other listed species that have the potential to occur at the Preserve based on the known or predicted range of the species. They are the eastern indigo snake (*Drymarchon couperi*) and the gopher frog (*Rana capito*). The xeric upland communities at the site provide habitat for all three species. A brief description of these species and their status is included in the following paragraphs.

Gopher tortoise (*Gopherus polyphemus*)

This medium-sized native land turtle is listed by the State as a Species of Special Concern (proposed for uplisting to Threatened). Gopher tortoises are typically found in dry upland habitats including scrub, xeric oak hammock, sandhills, and dry pine flatwoods. Burrows are excavated for protection from weather, fire, and predators, which provide refugia for more than 300 other species of animals that, have been recorded in gopher tortoise burrows. More than half of the Railhead Scrub Preserve, primarily the xeric uplands community, provides habitat for the gopher tortoise.

A gopher tortoise burrow survey was conducted at the Preserve (Johnson Engineering, 2005) in November and December 2005. According to the report, a total of 85 active, 139 inactive, and 43 abandoned gopher tortoise burrows were identified within the Preserve boundary. Calculations based on the number of active and inactive burrows identified and the acreage of the Preserve indicated that 172 gopher tortoises occupied the property at a density of approximately 2.5 tortoises per acre. Current threats to the tortoise population include the illegal ORV activity that has taken place at the site during the recent past and potential poaching for pet or consumption.

Eastern indigo snake (Drymarchon couperi)

This large, Federally- and State-listed Threatened snake inhabits a broad range of habitats but requires very large tracts of appropriate natural habitat unfragmented by roads to support viable populations. Although it was not directly observed on the Preserve, it may occur at the site based on its range and habitat preferences (i.e., the close association with gopher tortoise burrows). If this species occurs in the Preserve it is difficult that it can maintain a viable population due to the relatively small area of natural habitat available within an area surrounded by development that

is relatively isolated from other natural habitats. According to USFWS Multi-Species Recovery Plan for South Florida contiguous tracks of land in order of 10,000 acres or greater are required for the maintenance of viable indigo snakes population.

Gopher frog (Rana capito)

This amphibian is listed by the State as a Species of Special Concern. The gopher frog is a chunky medium-sized, boldly spotted frog that normally inhabits gopher tortoise burrows in dry sandy uplands that are within one mile of ephemeral or seasonal ponds and wetlands. Although the frog was not directly observed its presence is possible given it association with gopher tortoises burrows.

Gopher frogs migrate to ponds during the breeding season (summer in southern Florida). A seasonal pond located in the southern portion of the site may provide breeding habitat if this frog occurs at the Preserve. Maintaining gopher tortoise population and enhancement of ephemeral wetland will benefit gopher frogs at the Railhead Scrub Preserve.

2.6 Invasive Non-native and Problem Species

Several invasive, non-indigenous species are known to occur within Railhead Scrub Preserve. A list of plant species is available from the Florida Exotic Pest Plant Council (EPPC). However, Florida does not have an official invasive non-indigenous animal species list, but at least 400 exotic fish and wildlife animal species have been reported in Florida, and approximately 125 species are established.

2.6.1 Invasive and Problem Plant Species

A total of 52 introduced plant species have been found at Railhead Scrub, 17.1% of the flora. Of these, twelve are considered Category I: Invasive, and four are considered Category II: Potentially Invasive by the Florida Exotic Pest Plant Council (FLEPPC)(see Table 6).

The most problematic invasive plant species at Railhead Scrub are melaleuca (*Melaleuca quinquenervia*), Brazilian-pepper (*Schinus terebinthifolius*), and torpedo grass (*Panicum repens*). Melaleuca is abundant in some wetlands on the site, including the relict cypress dome and surrounding depression marsh in the center of the property, and depression marsh at the southeast and northwest corners of the property. In these areas it forms very dense stands. Brazilian-pepper is abundant along the property edges and in other disturbed areas. Downy rose myrtle is beginning to invade mesic flatwoods areas, especially in the southwest corner. Torpedo grass is invading wetlands throughout the site. Most of the other species in Table 6 are restricted to property edges and disturbed areas, and are not yet problematic in natural areas on the site, or occur at low densities.

Under certain conditions, especially following soil disturbance or drainage, some native plant species can become invasive. There are no native plants species at Railhead Scrub Preserve that are currently a management problem on the site. Management actions may cause some species to become problematic (see section 4.5.7).

Table 6: Invasive plant species at Railhead Scrub Preserve.			
Scientific Name	Common Names	FLEPPC	
Abrus precatorius	rosary-pea, crab-eyes	I	
Acacia auriculiformis	earleaf acacia	I	
Bauhinia variegata	mountain ebony, orchidtree	I	
Dioscorea alata	white yam	I	
Ficus microcarpa	laurel fig, indian laurel	I	
Lantana camara	shrubverbena	I	
Melaleuca quinquenervia	melaleuca	I	
Panicum maximum	guineagrass	II	
Panicum repens	torpedo grass	I	
Rhodomyrtus tomentosa	downy myrtle, rose myrtle	I	
Rhynchelytrum repens	rose natalgrass	I	
Sansevieria hyacinthoides	bowstring-hemp, mother-in-laws tongue	II	
Schinus terebinthifolius	brazilian-pepper	I	
Solanum viarum	tropical soda-apple	I	
Urena lobata	caesarweed	II	
Wedelia trilobata	Creeping oxeye	II	

2.6.2 Invasive and Problem Animal Species

An obvious problem with invasive and problem animal species was not observed at the Railhead Scrub Preserve. However, several species have the potential to impact the Railhead Scrub Preserve to varying degrees.

Feral domestic cat (*Felis catus*). – Domestic cats originated from an ancestral wild species, the European and African wild cat (*Felis silvestris*). The domestic cat is now considered a separate species. The impact of feral cats on wildlife is difficult to quantify, however, literature strongly indicates that feral cats are a significant factor in the mortality of small mammals, birds, reptiles, and amphibians. Because free-ranging cats often receive food from humans, they can reach population levels that may lead to abnormally high predation rates on wildlife, in areas affected by feral cat presence. When the wildlife prey is a threatened or endangered species, the result may be extirpation or extinction. Regular monitoring should include the presence of feral cat colonies near the Railhead Scrub Preserve and their impacts to native fauna.

Feral dogs (*Canis familiaris*). – As with feral cats, feral dogs may impact native wildlife at the preserve through increased predation, possibly resulting in extirpation or extinction of native species.

Red imported fire ant (Solenopsis invicta). – The red imported fire ant (RIFA) was introduced into the U.S. from Brazil into either Mobile, Alabama or Pensacola, Florida between 1933 and 1945 (Collins and Scheffrahn 2001). RIFA have been documented to cause harm to humans and wildlife as well as economic harm (Stimac and Alves 1994; Collins and Scheffrahn 2001; Willcox and Giuliano 2006). RIFA are omnivorous, but they tend to prefer insects as their primary food source (Willcox and Guiliano 2006). S. invicta have a number of impacts on wildlife. They have eliminated many areas of native ant populations through competition and

predation as well as eliminating food sources utilized by some wildlife species. Ground-nesting wildlife is especially susceptible to RIFA. Within the Railhead Scrub Preserve, *S. invicta* have the potential to affect ground-nesting birds; small mammals; reptiles such as gopher tortoise and native lizard and snake species; and native invertebrates (Willcox and Giuliano 2006).

Coyotes (Canis latrans). – Although coyotes are not an exotic species, they are not indigenous to Florida, having moved eastward from their original range in the western United States as a result of anthropogenic changes to the countryside favoring their habitat requirements. Evidence of the presence of coyotes have been observed at the Preserve in the from of tracks and scat, and recently, an excavation that appears to have been a former gopher tortoise burrow enlarged for use by coyotes was observed in the northern portion of the site. Coyotes commonly enlarge burrows made by other animals such as armadillos or gopher tortoises to use as dens. Coyotes may have a negative influence on indigenous wildlife as direct predators or as potential competitors for other predators that may occur at the Preserve such as foxes or bobcats; however, this species may prove beneficial in controlling potential problem species such as feral cats and raccoons.

The **lobate lac scale** (*Paratachardina lobata lobata*) was observed in the northeastern portion of the site in an area dominated by Brazilian pepper. A colony of **honeybees** (*Apis mellifera*) was observed within a cavity in a pond-cypress located in a melaleuca-infested wetland in the north-central portion of the Preserve. The presence of this colony may represent a hazard to visitors, particularly if the bees are Africanized.

Certain indigenous animals such as **raccoons** and **pine bark beetles** (*Dendroctonus frontalis*, *Ips* spp) may exhibit nuisance tendencies as a result of anthropogenic or natural disturbances of the ecosystem. Lack of predators and a prevalence of artificial food sources in adjacent areas may result in an unnatural increase in raccoon populations that may impact certain small vertebrate species and/or create a nuisance to adjacent residential areas. Alterations of the existing community structure by disturbances may facilitate severe outbreaks by native species such as the pine bark beetle.

2.7 Forest Resources

No commercial forests exist and timber extraction is not appropriate for this site.

2.8 Mineral Resources

No particular mineral are reported for the site and the extraction of minerals is not appropriate for this site.

2.9 Archaeological, Historical and Cultural Resources

According to studies done for the County by Coastal Engineering Consultants, published April 2000, there are no known archaeological finds on this site. The property is not within an area of historical and archaeological probability, and no historical or archaeological sites appear to be present in the property.

The County will notify the Division of Historical Resources immediately if evidence is found to suggest any archaeological or historic resources are present at the America's Business Park site. If any artifacts are identified on-site, staff shall cordon off the area, and a professional survey and assessment shall be instituted. The archaeologist shall prepare a report outlining results of the assessments and issue recommendations to County staff about management of any sites discovered, per provisions of the Land Development Code Section 2.2.25. This report shall be sent to the Division of Historical Resources. The County shall cooperate fully with direction from the Division of Historical Resources on the protection and management of archaeological and historical resources. The management of these resources will comply with the provisions of Chapter 267, Florida Statutes, specifically Sections 267.061 2 (a) and (b).

The collection of artifacts or the disturbance of archaeological and historic sites within the Railhead Scrub Preserve is prohibited unless prior authorization has been obtained from the Collier County Board of County Commissioners and the Department of State, Division of Historical Resources.

2.10 Scenic Resources

There are many scenic opportunities in the Preserve, including views of scrub and wetland communities which will be enhanced through time and appropriate management. The population of animal life, should increase with time and add to the overall scenic character.

3.0 Use of the Property

3.1 Previous and Current Use

Aerial photography taken 1940, 1952, 1962, 1975, 1985, 1989, 1993, 1996, and 1997 and recent physical visits to the site show that there has never been any development of the site. The photographs are available in the public records and available at the Collier County Property Appraisers Office (see Figure 6).

Currently, there is no sanctioned public use of the site. The only paved roadway accessing the site is Sun Century Road, a privately owned roadway. Even if it were public, access could not legally be accomplished, as the railroad parcel presents a significant barrier. To allow the public to Cross the railroad parcel would mean bringing any crossing up to federal railroad crossing standards, including grade elevation changes and installation of a railroad crossing signal. While not legally sanctioned, this entry is a major access point for the off road vehicles and dumping. Signage and fencing clearly describe the site as off limits to trespassers, however, the use by vehicular traffic and the dumping of refuse continues.

3.2 Planned Uses and Assessment of their Impacts

Future planned use will be consistent with primary preservation goal. Details of planned uses for the Railhead Scrub Preserve and an assessment of their potential impacts are provided in the following sections.

3.2.1 Identification of Public Uses Consistent with Preservation, Enhancement, Restoration, Conservation and Maintenance of the Resource

As defined in Ordinance 2002-63 section 5.9 the following are uses consistent with the site's classification:

- **Hiking**: Consistent with the nature of the site and its purpose.
- Nature Photography: There is potential for photography of the wildlife and plant life.
- **Bird Watching**: There is potential for bird-watching on the site.

Other uses that may be in principle compatible with preservation goals that are not feasible in this preserve include:

- **Kayaking/Canoeing**: There is no potential for boating of any kind on this site.
- **Swimming**: There is no potential for swimming.
- **Hunting**: The site is not large enough or remotely located enough to allow hunting.
- **Fishing**: There is no potential for fishing on this site.

3.2.2 Planned Public Uses and Assessment of Impacts

Trail Network: A trail network potentially including sections of raised boardwalk will be installed to allow for hiking and nature observation within the preserve. The suspension of the boardwalk will allow for the travel of the tortoise population and other small animals without their being impacted by the walkway as a barrier. Where possible the trails and raised boardwalk will be built along the lines of existing trails created by the off road vehicles to areas representative of the different habitats. This will minimize the impact of the construction and use which a boardwalk might create.

Parking Lot: Parking for up to 20 cars shall be developed to facilitate public access to the site. This parking lot shall be located along the future Veterans Memorial Blvd. in a specific location to be determined in the future and which is least likely to require disturbance of the natural habitat. If access is developed sooner by creating a dirt road that can be used to access the site, the same "least disturbance" principle shall apply.

Easements, Concessions, and Leases: There are no existing easements, concessions, or leases at Railhead Scrub Preserve. In accordance with the management goals of the preserve, no future easements, concessions, or leases are appropriate in association with this site, other than conservation related easements.

Landscaping: Future ornamental landscaping and natural area restoration of Railhead Scrub Preserve should include only site-specific native plant material that has been determined to be non-problematic at the site and whenever possible, site-specific seed sources should be utilized. In addition, hardwoods that may invade the natural areas should not be planted. An appropriate list of native species can be generated using the Natives for Your Neighborhood database at www.regionalconservation.org, using zip code 34110.

3.3 Adjacent Land Uses

Surrounding the preserve is a mixture of industrial, residential and office properties. Within the residential properties we have a mixture of mobile home rental properties on the NW corner and the high end residential community of Mediterra on the eastern perimeter. There is no access from the eastern side an as is evidenced in the aerials taken in 2005 there are no trails being created from the east. There is a trail from the mobile home community on the NW corner however the community itself does not appear to be the source of the intrusion. On the south side of the site there is undeveloped property, which includes a future ROW for Veterans Memorial Blvd., anywhere from 130 to 200' wide. This is the principal point of intrusion for off road vehicles. The west boundary of the preserve is abutting a railroad parcel, which rail line is not currently in use. To the south and east, a high school is planned to be opened in 2016.

3.4 Potential Surplus Lands

There are no potential surplus lands at Railhead Scrub. The Conservation Collier Ordinance (2002-63, Section 6, 1(f) states that any resale or lease of Conservation Collier lands must be in accordance with the goals of the Program, specifically, to conserve, protect, restore and manage environmentally sensitive lands.

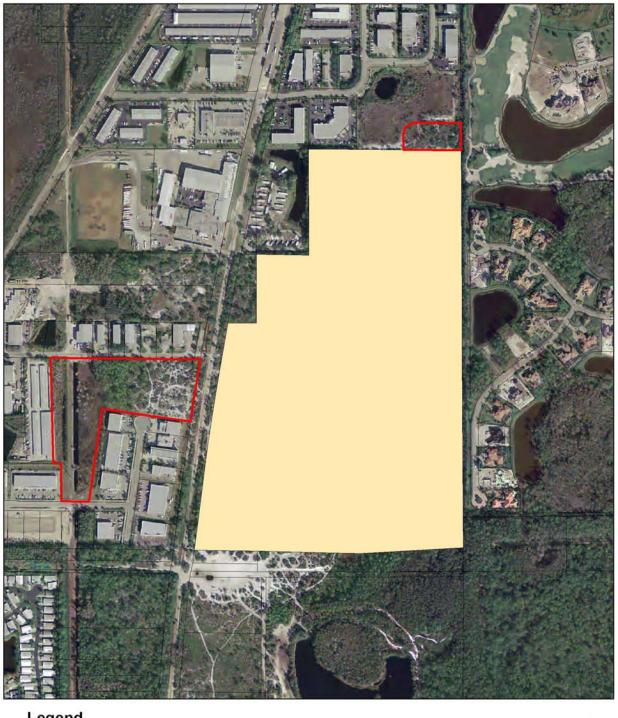
3.5 Prospective Land Acquisitions

Three parcels of land adjacent to Railhead Scrub should be considered for acquisition (refer to Figure 7 and Table 7). These adjacent properties have areas of quality xeric uplands. Because of the small amount of xeric uplands left in Collier County, the acquisition of these properties will be important in the long-term persistence of plant and animal species that currently reside at Railhead Scrub Preserve by allowing for larger population sizes. Although the acquisition of these parcels would desirable from the environmental point view there are no specific plans to to acquire the properties at this time.

Table 7: Recommended Acquisition Priorities								
Parcel Name/ID	Acres	Property Description	Acquisition Reason					
152600002	3.76	George P. Langford	Habitat					
152640004	2.87	George P. Langford	Habitat					
152680006	4.25	George P. Langford	Habitat					
152720005	3.98	George P. Langford	Habitat					
152760007	4.73	George P. Langford	Habitat					
152800006	4.72	George P. Langford	Habitat					
152840008	4.22	George P. Langford	Habitat					
152880000	4.08	George P. Langford	Habitat					
152920009	2.57	George P. Langford	Habitat					
153000009	4.26	George P. Langford	Habitat					
153040001	3.33	George P. Langford	Habitat					
153080003	2.60	George P. Langford	Habitat					
153400007	2.98	George P. Langford	Habitat					
154360007	1.45	George P. Langford	Habitat					
154400006	5.43	George P. Langford	Habitat					
154440008	1.44	George P. Langford	Habitat					
69030000354	1.38	Commercial Development Co.	Habitat					
		North Collier Ind. Center,	Habitat					
64040000064	10.49	Owners Association Inc.						

3.6 Analysis of Multiple-Use Potential

Although the Railhead Scrub Preserve encompasses lands that the public has historically accessed via trespass to use ORVs and to gather for recreational purposes, future potential uses of this site will be restricted to conservation, preservation and restoration with limited public assess primarily for passive recreation (Table 8). The Railhead Ordinance constrains the use of this property to "primary objectives of managing and preserving natural resource values and providing appropriate natural resource-based recreational & educational opportunities."



Legend

Consider Acquisition Railhead Scrub Boundary

Parcels_Ownership

Figure 7: Properties Recommended for Acquisition

The Railhead Scrub Preserve will not provide opportunities for active outdoor recreation such as public camping, fishing, hunting, boating, sports, however, there is still opportunity for multiple public types of passive public use, such as hiking, nature photography, wildlife observation, bird watching, etc. Aside from pure conservation the preserve, and public access for passive recreation, the site may also serve as a learning lab to be used by local educational programs and a research site for environmental projects if such projects do not conflict with management goals.

The following table (Table 8) identifies the types of uses and activities that are appropriate for the Preserve.

Table 8: Analysis of Multiple-Use Potential in the Railhead Scrub Preserve									
Activity	Approved	Conditional	Rejected						
Protection of endangered and threatened species	X								
Ecosystem maintenance	X								
Soil and water conservation	X								
Hunting			X						
Fishing			X						
Wildlife observation	X								
Hiking	X								
Bicycling		X							
Horseback riding			X						
Timber harvest			X						
Cattle grazing			X						
Camping			X						
Apiaries			X						
Linear facilities (pipelines, power lines)		X							
Off road vehicle use			X						
Environmental education	X								
Citriculture or other agriculture			X						
Preservation of archeological and historical sites	X								
Other uses such as conservation research		X							

4.0 Management Issues, Goals and Objectives

This section describes the main management, issues, goals, and objectives for Railhead Scrub Preserve as well as the overall management framework. Central to the management of the Preserve is the mission of Conservation Collier Program, and the goals and objectives set forth in this management plan. As a preamble to the specific set of goals and objectives for the next ten (10) years, the URS team developed a desired future conditions vision for the preserve. Each management subject area is addressed, starting with a description of immediate issues, if any, and followed by a discussion of needs for the subject and a description of the intended management direction and proposed interventions.

4.1 Management Framework

Each property purchased by Conservation Collier shall have its own management plan. The Conservation Collier Ordinance requires that an "Interim" Management Plan be developed within 60 days of purchase and that a "Final" management plan be developed within 2 years. After that, property management plans must be updated every 5 years. Interim plans shall be concerned with basic items such as removal of invasive exotics and trash, establishing site security, developing management partnerships and planning for public access. All management plans start in the Lands Evaluation and Management subcommittee and must be approved by both the Conservation Collier Land Acquisition Advisory Committee (CCLAAC) and the Board of County Commissioners".

This property shall be managed only for conservation, protection and enhancement of natural resources and for public outdoor recreation that will be compatible with the conservation, protection and enhancement of the site and its surrounding lands. Public use of the site will not be possible until legal public access can be created. Immediately after acquisition in October 2004, an Interim Management Plan was developed for the property under its previous name, the Americas Business Park Property (Collier County Environmental Services Department. November, 2004). This Interim Management Plan identified the key management priorities and issues within the site, relating primarily to asset protection, and gave direction for management for the first two years.

The Collier County Environmental Services Department will be solely responsible for managing the Railhead Scrub Preserve, but will seek to obtain grants and partnerships for management activities.

4.1.1 CARL/Florida Forever Management Prospectus

The Railhead Scrub Preserve was acquired entirely with Conservation Collier Program Funds, and is not subject to Florida Forever management requirements. However, the plan is intended to be consistent with the State Land Management Plan. The content of this plan is in accordance with the Acquisition and Restoration Council recommendations for management plans and the guidelines provided by the staff of DSL.

These lands are designated for use as conservation sites with passive recreation use. They are to be managed under the single-use concept and, as such, management activities should be directed toward the preservation of resources. Long-range plans shall generally be directed toward the restoration of disturbed areas and the perpetuation and maintenance of natural communities. Management activities will also stress the protection of threatened and endangered species (2006 Florida Forever Five-Year Plan).

4.1.2 FCT Management Commitments

While the Railhead Scrub Preserve was acquired exclusively with fund from the Conservation Collier Program, funding from the Florida Communities Trust (FCT) may be sought for additions to the Preserve. In those cases, although these lands are managed under Collier County's authority, the matching funds provided by FCT carry with them certain obligations. The Florida Communities Trust, Florida Forever Program Rule 9K-7.011, F.A.C. requires all grant recipients to submit a Management Plan for approval prior to the release of grant funds.

This management plan ensures that any lands acquired with FCT funds will be developed in accordance with the grant award agreement and in furtherance of the purpose of the grant application. Additionally, management is guided by the purpose and intended use of the land described in the land acquisition project selection process. Other statutes and rules also control the use of the land. For lands acquired with FCT matching funds, an annual stewardship report will be prepared and submitted to FCT each year. The annual report will evaluate the implementation of this management plan.

4.1.4 Manager

The Site Manager for Railhead Scrub Preserve is:

Melissa Hennig, Environmental Specialist, Collier County Environmental Services Department.

Phone: (239) 213-2957 Fax: (239) 213-2960

E-mail: Melissahennig@Colliergov.net - or - ConservationCollier@Colliergov.net

4.1.5 Preserve Rules and Regulations

Until a specific ordinance can be created to govern visitor use of Preserve land, this Preserve as well as other Conservation Collier sites will operate under Collier County Ordinance 76-48, as amended (the current version is 81-3), the parks ordinance (Appendix 5).

No dumping, use of unauthorized vehicles, or removal or destruction of natural resources shall be permitted within the preserve. The goal is to allow limited nondestructive public access to natural resource habitat and native plant communities and animal species.

4.1.6 Land Management Review and Revision Summary

Railhead Scrub Preserve was not acquired with any state or federal funds and Collier County has not yet entered into any land management review process. Therefore, Railhead Scrub Preserve is

not constrained to any land management review other than that required by the Conservation Collier Ordinance every 10 years with 5 year review.

4.2 Desired Future Conditions

This section includes a narrative of proposed future conditions for the site's natural areas. Management techniques to achieve these conditions are described in the following sections.

Following recommended management actions, and the results of adaptive management where needed, Railhead Scrub will have xeric upland (scrub/scrubby flatwood), mesic flatwood, cypress dome, and depression marsh habitats that have a similar structure and composition to those that existed before non-indigenous people settled the region.

Xeric uplands on the site will not be fragmented by a mosaic of trails, but instead will have larger blocks of vegetated areas, fragmented by only a few management trails. Most ORV trails will be restored (some left for management access), with vegetation structure and composition resembling intact xeric uplands areas. The community will have undisturbed ecotones with mesic flatwoods and other plant communities. Vegetation structure will vary naturally with time since fire. Immediately post fire most shrubs will be topkilled or dead, with large areas of bare sand between hardwood patches. As time since fire increases shrub gaps will grow increasing close together, reducing the size of open sand areas. When shrubs have grown sufficiently close together, fire will again be necessary.

Mesic flatwoods will burn every 3-7 years in the center of the property. This mesic flatwoods area south of the cypress dome will be managed to keep saw palmettos at heights of less than 3 feet and hardwoods and palm cover sparse (< 25%), allowing for a diverse and dense herb layer. Mesic flatwoods on slopes will have dense saw palmetto fringes, but fires will be used every 8-25 years to reduce the total area covered by dense palmettos to improve habitat for native herbs and grasses. Fires will be allowed to burn into surrounding plant communities, including xeric uplands and cypress domes, where under property prescription they will extinguish themselves due to limiting vegetation structure and moisture levels.

The cypress dome will have a canopy of pond cypress trees, and an open canopy pond or marsh in the interior. Larger pond cypress trees and hardwoods will be present in the deeper water of the interior of the dome. The understory will consist of sparse native hardwoods and a diverse native herb layer. Melaleuca and other exotic plants will be eradicated. Fires will enter the edges of the dome from the adjacent plant communities but will be extinguished by standing water or soil moisture levels.

Depression marshes, including the large depression marsh on the south edge of the property, will be dominated by a diverse assemblage of native plants. They will not be used by off road vehicles. Exotic plants will not be present. Fires will enter the depression marshes as they burn from surrounding plant communities.

4.3 Major Accomplishments during previous years

Major accomplishments that have been achieved at Railhead Scrub Preserve since acquisition are listed in Table 9.

Table 9: Major Accomplishments during previous years	
Accomplishment	Year(s)
Complete Interim Management Plan	2004
Determine actions necessary to open site for public use	2004, 2005
Install temporary signs	2004
Gopher tortoise surveys	2005, 2006
Coordinate with Parks and Recreation Department on partnership potential	2006

4.4 Goals for the 10 year period 2007-2016

A set of goals for Railhead Scrub Preserve were developed in conjunction with the drafting of this Management Plan. The goals in this plan are tailored specifically for the Railhead Scrub Preserve, based on the purposes for which the lands were acquired, the condition of the resources present, and management issues for the property. The preserve manager should be familiar with the entire Management Plan. Goals and objectives from the interim management plan for the Railhead Scrub Preserve were reviewed to determine if they remain meaningful and practical and should be included in this plan. The goals presented here reflect programmatic goals and ideas of Conservation Collier personnel in charge of managing and protecting the area, as well as input from cooperative managers, user groups, and other stakeholders from outside the program. Conservation Collier staff believes the goals are consistent with the various forms of guidance provided to managers.

Management issues are discussed below in separate sections. Within each section, approaches for dealing with these issues are described. The ability to implement the specific goals and objectives identified in this plan is dependent upon the availability of funding resources. The following goals have been identified for the Railhead Scrub Preserve:

- Goal 1: Eliminate or significantly reduce human impacts to indigenous plant and animal life;
- **Goal 2:** Implement a biological research and monitoring program to keep an updated inventory and status of plant and animal species populations in all habitats;
- **Goal 3:** Remove populations of exotic plants and animals to restore natural habitats and reduce fuel loads;
- Goal 4: Conduct additional measures to restore native vegetation;
- Goal 5: Implement prescribed fire program;
- Goal 6: Enhance Native and Listed Species Management;
- Goal 7: Develop the required facilities for intended public use;
- Goal 8: Establish and operational plan for the Railhead Scrub Preserve
- Goal 9: Develop a plan for disaster preparedness

4.5 Control of Human Impacts

The following objectives directly relate to Goal 1:

Objective 1a: Eliminate off road vehicles (ORVs) from the preserve except for management of security purposes

Objective 1b: Safely remove waste and take to a landfill

Objective 1c: Post and maintain no dumping signs at all entry locations in preserve

Objective 1d: When Veteran's Memorial Blvd. is constructed, place barrier fencing to reduce construction impacts and retain fencing along the roadway to reduce animal mortality.

4.5.1 Security Management

The site is currently being vandalized by off road vehicles and used as a garbage dump. In order to provide for the safety of those who will be lawfully using the site for passive recreation and research, and to insure that the programs of ecological preservation and restoration can take place unabated, strong security measures should be put into effect as soon as possible.

We would breakdown the measures to be taken into three areas. A summary of security recommendations is described in the paragraphs below.

1. The Creation of a Secure Perimeter:

Currently the perimeter consists of open areas with only major dirt roads having gates. The gates are consisting of galvanized fence hung from 5' creosote poles. Even the chained entry has been routinely breached by trespassers. The trespassers have had no trouble to either entering the site after breaking in, or parking outside the property and driving their off road vehicles onto the site. To address this issue, the perimeter will be fenced with 4-foot field fencing and staff will work with the Collier County Sheriff's office to address trespass incursions.

As the preserve is formally opened and activity becomes commonplace, illegal dumping and trespassing should decrease. Setting up a site visit schedule that will allow staff to keep tabs on what is going on. However, If this is not effective, additional solutions will be sought, up to and including potential to construct a vegetated berm (Figure 8) along the western perimeter and /or contracting private security.

2. Procedures and pathways for fire and rescue.

Management shall coordinate emergency pathways with emergency entryways around the preserve. The pathways may have compacted subsurface to allow for fire equipment. EMT access may be accommodated either by widened boardwalks or at-grade compacted pathways.

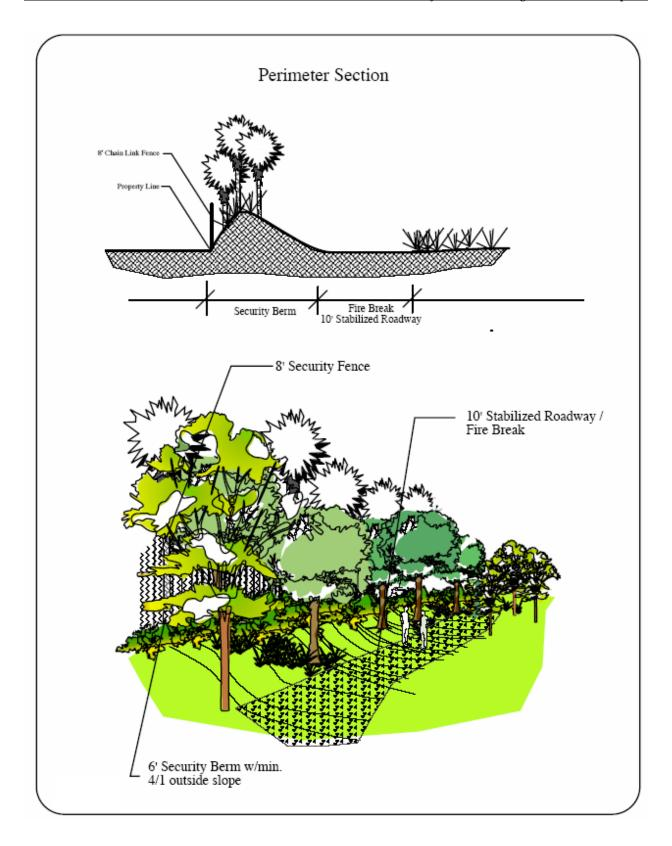


Figure 8: Railhead Scrub Preserve Perimeter Fence and Berm

4.5.2 Control Dumping

In addition to removing the debris and litter that is currently found at the Railhead Scrub Preserve, Collier Conservation shall establish a strategy for the long-term control of illegal dumping. This practice continues as one of the main habitat destruction and degradation of natural areas an preserves in South Florida. The strategy should include signs indicating the fines and penalties for illegal dumping, a phone number for reporting incidents, and other targeted enforcement efforts. In order to improve the effectiveness of the overall dumping control efforts Conservation Collier should consider opportunities to increase community outreach and involvement.

The key to control dumping successfully may be to increase public awareness of the problem and its implications. Illegal dumping control programs must use a combination of public education, citizen participation, site maintenance, and authorized enforcement measures to address illegal waste disposal. Focusing on win-win scenarios may increase public interest and develop a neighborhood pride. For example, cleanup efforts followed by proper landscaping and beautification efforts may discourage future dumping, as well as provide open space and increase property values.

4.5.3 Control Impacts from Adjacent Land Development

It will be necessary for Conservation Collier to ensure that all site development occurring adjacent to the Railhead Scrub Preserve is properly permitted prior to the commencement of any construction activities. All existing local, state, and federal regulations should be strictly followed and enforced during any site development adjacent to the preserve.

It shall be the responsibility of the developer to establish and utilize turbidity and erosion control measures (i.e., rock bags, silt fences, turbidity barriers, appropriate landscaping, etc.), wildlife protection measures (e.g., protective fencing or barriers), and vegetation protection measures (i.e., protective fencing or barriers). If any site developer working in areas adjacent to the preserve does not take the necessary control measures, construction shall be immediately halted until control measures are put into place and mitigation and/or remediation will be the sole responsibility of the developer.

4.6 Research and Monitoring

The following objectives directly relate to Goal 2:

Objective 2a: Establish a long-term biological monitoring program and conduct additional wildlife surveys

Objective 2b: Install permanent vegetation monitoring plots in all habitats

Objective 2c: Install permanent photo points in all habitats

Objective 2d: Analyze monitoring data and summarize results in an annual report

Objective 2e: Ensure that all research and monitoring projects have all required permits from relevant agencies

The long-term management of Railhead Scrub should be based on biological data. Changes following baseline conditions should be assessed as negative or positive, and management strategies changed appropriately. This section discussed information needs and long-term monitoring needs.

Railhead Scrub currently has a thorough plant inventory, based on data collected by Jim Burch in the 1990s and in 2006 by Bradley. The site should be inspected at regular intervals (ca. 5-10 years), to detect new invasions (of natives or exotics), and extinctions. Areas undergoing extreme restoration should be assessed more frequently (at least annually). While some wildlife data has been collected by Breiner, additional baseline data should be collected, especially on invertebrates, small mammals, reptiles, and amphibians. Trapping arrays, coverboard sampling, and time constrained searches should be conducted. Wildlife sampling, like plant sampling, should take place at regular intervals (ca. 5-10 years) to detect long-term trends.

Particularly important is the monitoring of the gopher tortoise population level and status. As a starting point for this monitoring program a baseline survey shall be conducted to determine the actual number and structure of the gopher tortoise population and a gopher tortoise habitat assessment to determine the optimum population density habitats at the site. The surveys shall include the use of a camera and monitor system (tortoise cam) that would be introduced into a burrow to determine if the burrow is occupied. In this manner, gopher tortoise numbers at the site would be directly assessed and not represented by an approximate number based on an active/inactive burrow formula.

Permanent vegetation monitoring plots should be established in each plant community. A sampling design should be established to detect changes in species composition and structure. These plots should be sampled annually to determine trends, especially where management is taking place. Photo points should be established at each plot and at other random locations on the property. Photo point locations should be marked with a rebar and the position recorded with a GPS. All photo points should be taken at a standard height from a tripod or monopod, a standard focal length (e.g. 28 mm), and a high focal stop (e.g. f/18 or higher) for maximum depth of field. These settings should be the same when new photos are taken.

4.7 Control Exotic, Invasive and Problem Species

The following objectives directly relate to Goal 3:

- **Objective 3a:** Eliminate Brazilian-pepper around perimeter, disturbed areas, and mesic flatwoods.
- **Objective 3b:** Remove by hand incipient populations of melaleuca in small depression marshes and other habitats.
- **Objective 3c:** Remove dense populations of melaleuca from relict depression marshes, cypress dome, and mesic flatwoods with logging machinery.
- **Objective 3d:** Ensure that control measures are not deleterious to native plants and animals species, particularly rare species
- **Objective 3e:** Develop and implement a surveillance program for potential problem species including invasive plant species

Objective 3f: Take early action as required to maintain potential problem species population at the lowest practical level.

4.7.1 Exotic Plant Control by Habitat

This section provides management recommendations for invasive non-native plant species, in each habitat type. In addition, specific control techniques suitable for the preserve are provided.

Scrub/Scrubby Flatwoods

There is currently almost no problem with invasive plants in xeric uplands. Brazilian-pepper plants are rarely found. Other ruderal species may sometimes be found in areas with soil disturbance. Any exotic plants should be killed with herbicides. The community should be continually monitored for new populations of exotic plants and these should be treated with herbicides immediately.

Mesic Flatwoods

Brazilian-pepper and melaleuca are significant problems in some parts of this community. Downy rose myrtle is also starting to invade some areas. These species should be controlled with herbicides and removed from the site (to reduce fuel loads). The herb layer should be monitored for other exotic species as the palm and shrub layer is opened (with removal of exotic hardwoods and after fires). Torpedo grass (*Panicum repens*) and other exotic herbs and grasses may invade. They should be treated with herbicides.

Cypress Dome

The cypress dome represents the largest control problem for exotic plants. It, and the surrounding historical basin marsh, are now dominated by melaleuca. Restoration of this area to cypress dome will require removal of all melaleuca trees. Trees should be removed entirely, leaving little or no mulch or debris. A mechanical logging operation is probably the most feasible method. Logging machinery should be used in the winter dry season when no standing water is present (and preferable when soils are dry) so minimize soil disturbance. A track vehicle instead of a wheeled vehicle is preferred.

Depression Marsh

Depression marshes at Railhead currently have only one exotic plant – melaleuca. They are otherwise dominated by native species. Melaleuca, depending on density should be treated with herbicides and removed by hand, or in dense forests should be logged (see cypress dome treatment above). Following removal, especially of dense stands, the herb layer should be monitored for establishment of other exotic species, especially torpedo grass.

4.7.2 Exotic Plant Control Methodology

Land managers in Florida have developed effective chemical control measures for most of the state's exotic plant species. Kline & Duquesnel (1996) provides a compilation of control techniques and appropriate herbicides for control of exotic plant species in Florida, and specifically discuss eight of the FLEPPC listed plant species at Railhead Scrub. General control guidelines for exotic plants at Railhead Scrub are provided below. Certain herbicides should not be used at Railhead Scrub, including Arsenal (imazapyr) and Velpar (hexazinone) unless

absolutely necessary. These herbicides are soil active and can cause non-target damage and persist on the site for some time. More appropriate chemicals to use are Garlon 4 and 3a (triclopyr), RoundUp and RoundUp Pro (glyphosate), and Rodeo (glyphosate).

Trees and Shrubs

Exotic trees and shrubs that have been recorded at Railhead Scrub include Brazilian-pepper (Schinus terebinthifolius), downy rose myrtle (Rhodomyrtus tomentosus), earleaf acacia (Acacia auriculiformis), laurel fig (Ficus microcarpa), orchidtree (Bauhinia variegata), melaleuca (Melaleuca quinquenervia), royal Poinciana (Delonix regia), shrubverbena (Lantana camara), and yellow poinciana (Peltophorum pterocarpum). Only Brazilian-pepper, downy rose myrtle, earleaf acacia, melaleuca, and shrubverbena are or are expected to be invasive in the habitats at Railhead Scrub. These should be top priorities for removal. In general, saplings and adults of these species can be controlled with basal applications of Garlon 4; seedlings can be hand-pulled. Melaleuca should be controlled with a cut surface application of Garlon 3a. However, dense stands at Railhead Shrub should be controlled with logging equipment as described in the previous for the cypress dome.

Vines

Exotic vines that have been recorded at Railhead Scrub include rosary pea (*Abrus precatorius*), white yam (*Dioscorea alata*), and wild balsam apple (*Momordica charantia*). While all are invasive species, not are expted to become especially problematic in the habitats at Railhead Scrub. They will persist as more common species in disturbed areas. Rosary pea and white yam can be controlled with application of Garlon 4 or Garln 3a. Wild balsam apple can be hand pulled.

Perennial Forbs

Introduced perennial forbs that have been recorded at Railhead Scrub include bowstring hemp (Sansevieria hyacinthoides), Caesar weed (Urena lobata), century plant (Agave angustifolia), cochineal cactus (Opuntia cochenillifera), Colombian waxweed (Cuphea carthagenensis), common dayflower (Commelina diffusa), creeping oxeye (Wedelia trilobata), hairy indigo (Indigofera hirsuta), lima (Sida cordifolia), little ironweed (Vernonia cinerea), serpent fern (Phymatosorus scolopendria), shrubby false buttonweed (Spermacoce verticillata), smooth rattlebox (Crotalaria pallida var. obovata), threeflower ticktrefoil (Desmodium triflorum), tropical soda-apple (Solanum viarum), and wild bean (Macroptilium lathyroides). The most troublesome of these species at Railhead Scrub is caesarweed, which can invade fire suppressed mesic flatwoods, and increase in abundance after hardwood and exotic removal and fires. Caesarweed can be controlled with basal application of Garlon 4. The other species are primarily weeds of disturbed areas and are not expected to become especially problematic at Railhead Scrub (including tropical soda-apple). Century plant can be controlled by application of Garlon 4 to the terminal bud. Cochineal cactus can be hand pulled. Tropical soda-apple can be controlled with a basal application of Garlon 4. Common dayflower and creeping oxeye can be controlled with hand pulling and Roundup. There should be no need to treat the remaining species.

Annual and Short-lived Forbs

Introduced annual or short-lived forbs that have been recorded at Railhead Scrub include Dixie ticktrefoil (*Desmodium tortuosum*), flattop mille graines (*Hedyotis corymbosa*), grassleaf spurge

(Euphorbia graminea), largeflower Mexican clover (Richardia grandiflora), lilac tassleflower (Emilia sonchifolia), Madagascar periwinkle (Catharanthus roseus), Malaysian false-pimpernel (Lindernia crustacea), spiny amaranth (Amaranthus spinosus), and tropical Mexican clover (Richardia brasiliensis). None of these are likely to become invasive in natural areas at Railhead Scrub. If control is ever desired, all can be treated with RoundUp.

Grasses and Sedges

Introduced grasses and sedges that have been recorded at Railhead Scrub include Awned halfchaff sedge (Lipocarpha aristulata), Bahia grass (Paspalum notatum), Bermuda grass (Cynodon dactylon), crow's foot grass (Dactyloctenium aegyptium), guineagrass (Panicum maximum), hurricane sedge (Fimbristylis cymosa), Indian crabgrass (Digitaria longiflora), low flatsedge (Cyperus pumilus), Piedmont flatsedge (Cyperus distans), red lovegrass (Eragrostis secundiflora subsp. oxylepis), rose natalgrass (Rhynchelytrum repens), signal grass (Urochloa subquadripara), thalia lovegrass (Eragrostis atrovirens), torpedograss (Panicum repens), and West Indian dropseed (Sporobolus indicus var. pyramidalis). At Railhead scrub Bermuda grass, crow's foot grass, rose natalgrass, and torpedograss are currently invasive or could become invasive following management activities. Control of all grasses can be achieved by application of RoundUp. Hand pulling of rose natalgrass or other species can be done in low density colonies.

4.7.3 Other Problem Species Management

There are currently no major native plant or animal species that are problematic at Railhead Scrub (see section 2.6). However, following restoration activities in cypress dome and mesic flatwoods habitats some may become problematic. Which species will be become problematic, if any, will not be known until after initial management activities are initiated.

In mesic flatwoods vines may become abundant following burns or exotic plant removal, particularly muscadine grape (*Vitis rotundifolia*). This native vine, already present in mesic flatwoods at low densities, can be aggressive after disturbances and form dense colonies, and killing hardwoods and palms, climbing into pines, and persisting for years. It should be controlled with herbicides if its populations start to grow. In flatwoods bracken fern (*Pteridium aquilinum*) can also become problematic, especially after high intensity fires. It should be controlled with herbicides, especially Asulox which is specific to bracken fern, other ferns, and some grasses. It should be applied to new growth, either soon after disturbance (including fire), or after the plants are cut manually. More than one application may be required.

In cypress dome many plant species could potentially become pests following the recommended restoration activities, but it is hard to predict which will recruit after melaleuca removal.

Indigenous and non-native vertebrate and invertebrate species may become pests under certain conditions. Control of indigenous pest species is recommended if they interfere with management goals. Potential pest species mentioned before (section 2.6) should be monitored to determine if these organisms may develop into problem species.

If feral cat colonies are found near the Preserve, the element that sustains an undesirable population should be identified and eliminated (i.e., refuse bins, dumpsters, and supplementary

feeding by humans). A similar approach shall be taken to control feral dog populations, through elimination of the elements that sustain their undesirable population.

Considerations should be made about the risk involved by the presence of honeybees in the cypress dome area. Particularly important is the risk that they are or may become Africanized and pose a threat to visitors using the proposed trail for bird and other wildlife watching. If management perceives it as high level hazard the colony shall be eliminated.

4.8 Additional Measures to Restore Native Vegetation

The following objectives directly relate to Goal 4:

- **Objective 4a:** Maintain a revised GIS map and description of FNAI natural communities and disturbed areas on the property
- **Objective 4b:** Reestablish soil levels and natural vegetation in the deep trails created by ORV use in the xeric upland habitat.
- **Objective 4c:** Plant native scrubby flatwoods plant species in closed ORV trails in scrubby flatwoods.
- **Objective 4d:** Plant native xeric uplands plant species in closed ORV trails in xeric uplands.
- Objective 4e: Plant cypress trees in cypress dome after melaleuca removal
- **Objective 4f:** If necessary, plant native cypress dome species in cypress dome after melaleuca removal
- **Objective 4g:** If necessary, plant native depression marsh species in depression marsh after melaleuca removal

4.8.1 Soil Management

Soil management at Railhead Scrub requires several strategies. The elimination of off road vehicles (ORV) is the most important. ORVs are destroying vegetation in xeric uplands, creating wide trails. Sand from these trails is eroding, creating linear depressions in the plant community. ORV use should be stopped and the trails should be replanted. Sand may have to be augmented in some areas.

Accumulations of leaf and pine needle litter in mesic flatwoods (and eventually in xeric uplands), changes soil chemistry and limits habitat quality for native herbaceous species. Organic soils and leaf litter, when they accumulate, should be eliminated by periodic fires. Where there is already excessive accumulation of organic matter, such as in mesic flatwoods in the southeastern portion of Railhead Scrub, winter backing fires should be used. Restored depression marshes should only be burned when water is present to prevent burning of organic soils.

Melaleuca control in the cypress dome will require heavy machinery to be used in that community. This activity should be conducted in the dry season when there is no standing water, preferable when the soils are as dry as possible, to minimize soil disturbance. Following melaleuca removal the area may need to be revegetated with native herbaceous plant species, depending on what plant species recruit following the restoration.

4.8.2 Natural Communities Management

Two management actions are critical for preservation of the habitats in the preserve, the prevention of all terrain vehicles and the control of exotic and invasive species. Specific recommendations applicable to each community type are included in the paragraphs below.

Xeric uplands

Once ORV use is stopped, the trails and other areas they have destroyed should be revegetated. Shrubs should be planted in trails, including sand live oak (*Quercus geminata*), myrtle oak (*Quercus myrtifolia*), Florida rosemary (*Ceratiola ericoides*), hog-plum (*Ximenia americana*), and coastalplain staggerbush (*Lyonia fruticosa*). Many native herbs will probably colonize these areas. The trails should be monitored for invasion of exotic plants and native weedy (ruderal) species, which should be removed when found.

The xeric uplands at Railhead Scrub Preserve have not burned in more than 54 years, much longer than the expected historical fire frequency. A summer fire should be conducted after trails are vegetated and the plants have become established (see section 4.9).

Continuous ORV use in the xeric uplands have left deep trails at lower elevations that adjacent undisturbed areas. These trail depressions are causing erosion and leaving plant roots exposed. Raking sand back into trails may assist in the reestablishment of vegetation in and along the edges of the trails. Trials should be conducted in a few places. These trial areas should be monitored for invasive plant species before this technique is carried out on a larger scale.

Mesic flatwoods

Two management strategies will be applied to mesic flatwoods, one strategy for the flatwoods in the center of the property south of the cypress dome, and another for those on slopes. Exotic plants should be removed from all areas of mesic flatwoods. Exotics are particularly problematic on slopes, where dense stands of melaleuca and Brazilian-pepper have formed.

The center flatwoods are currently in good condition. They should be burned every 3-7 years. Burns should be allowed to move across ecotones into adjacent plant communities. Burns are recommended during natural peak season (i.e. spring), but burns should also be conducted at other times of year if logistically advantageous.

Mesic flatwoods on slopes on the site probably had historically dense understories of saw palmetto. These dense palmettos however probably occurred further down slope, but because of fire suppression at Railhead Scrub, they now reach almost all the way upslope to xeric uplands. Fires should be conducted to minimize saw palmetto densities upslope to improve habitat for herbs and grasses, but allow a dense zone of taller palmettos down slope. Burn crews should assess fuel loads before fires. Some areas may require manual removal of hardwoods. Fire frequency in these areas is probably similar to xeric uplands, about every 8-25 years.

Cypress dome

Restoration of the cypress dome will require removal of a dense forest of melaleuca. See section 4.7 for exotic removal recommendations.

Following melaleuca removal the area will have to be revegetated with native plants. Initial plantings should be targeted at restoration of the pond cypress (*Taxodium ascendens*) canopy. The herb layer should be monitored for recovery. If exotic plants recruit then they should be treated with herbicides. Planting of native herbs and grasses may be required if they do not appear spontaneously. An appropriate list of native species for the cypress dome habitat can be generated using the Natives for Your Neighborhood database at www.regionalconservation.org, using zip code 34110.

Depression marsh

Aside from drainage, which probably cannot be controlled, the two biggest threats to depression marsh habitats at Railhead Scrub Preserve are ORV activity and invasion of melaleuca. ORV activity has completely eliminated vegetation from the depression marsh at the southern edge of the property. Melaleuca has become a dominant in other depression marshes at the southeast and northwest corners of the site, and the depression marsh surrounding the cypress dome.

After ORV activity has ended and melaleuca is removed, the herbaceous layer should be monitored. Native plant species may spontaneously recruit. Exotic species, including herbs and grasses (especially torpedograss) may also appear and should be treated with herbicides. If recruitment of suitable natives does not occur then native species should be planted. An appropriate list of native species for the depression marsh habitat can be generated using the Natives for Your Neighborhood database at www.regionalconservation.org, using zip code 34110.

4.9 Prescribed Fire Program

The following objectives directly relate to Goal 5:

- **Objective 5a:** Develop burn plan for the property by taking the suggestions herein as a point of departure.
- **Objective 5b:** Delineate fire management and rescue access routes and provide this information to the police department and emergency services
- **Objective 5c:** Conduct one or more prescribed fires in xeric uplands after planted shrub species have become established.
- **Objective 5d:** Conduct one or more prescribed fires in depression marshes when native vegetation is established following melaleuca removal.
- **Objective 5e:** Conduct one or more prescribed fires in mesic flatwoods after following melaleuca and Brazilian-pepper removal
- **Objective 5f:** Install firelines to facilitate fire management, utilizing practices to minimize impacts to ecotones and wildlife populations
- **Objective 5g:** Establish a system for notifying neighboring landowners in advance of prescribed burns (via email, phone trees, etc.) and use this system before each burn
- Objective 5h: Establish pre- and post-burning monitoring to assess fire effects
- **Objective 5i:** Protect the Railhead Scrub Preserve from wildfires.
- **Objective 7j:** Explore the use of alternatives to fire for those management units where prescribed burning appears impossible to achieve.

The use of prescribed fire as a management tool will be critical to the long-term health of the natural habitats and native species at Railhead Scrub Preserve. Xeric uplands, mesic flatwoods, and depression marshes all require periodic fires.

To prepare for fire management fire lines should be established on the property. Many trails currently exist that can be used for fire lines and new fire lines will need to be created. A fire line should be created around the entire perimeter of the site after exotic removal. Additionally, fire management units of approximately 5 acres in size or smaller should be established,. The units so defined can also be used for other management purposes prior to application of prescribed fire (see Figure 9 and Table 10 for suggested fire lines and fire units). Fortunately, the perimeter is dominated by exotic pest plants, especially Brazilian-pepper, so the creation of fire lines will help reduce exotic plant cover. New fire lines should be constructed so that no organic material including mulch is left which would create a substrate for exotic plants to recruit.

Table 10: Burn Zones for Fire-Dependent Natural Communities										
Burn Zone	Description	Acres	Fire Frequency (years)	Next Intended Burn						
CD1	Melaleuca/Cypress Dome	5.5	NA	NA						
ME1	Melaleuca	0.6	NA	NA						
ME2	Melaleuca	2.4	NA	NA						
MF1	Mesic Flatwoods	2.9	8-25	2008						
MF2	Mesic Flatwoods	4.9	3-7	2008						
MF3	Mesic Flatwoods	2.6	8-25	2009						
MF4	Mesic Flatwoods	5.1	3-7	2009						
MF5	Mesic Flatwoods	2.9	3-7	2008						
MF6	Mesic Flatwoods	1.1	3-7	2007						
MF7	Mesic Flatwoods	5.3	3-7	2007						
MF8	Mesic Flatwoods	3.4	3-7	2008						
MF9	Mesic Flatwoods	1.9	3-7	2010						
MF10	Mesic Flatwoods	0.5	3-7	2007						
MF11	Mesic Flatwoods	1.3	3-7	2007						
PO1	Pond	0.4	NA	NA						
XE1	Xeric Uplands	4.6	8-25	2009						
XE2	Xeric Uplands	2.1	8-25	2012						
XE3	Xeric Uplands	3.6	8-25	2013						
XE4	Xeric Uplands	2.4	8-25	2014						
XE5	Xeric Uplands	3.8	8-25	2015						
XE6	Xeric Uplands	4.0	8-25	2010						
XE7	Xeric Uplands	3.1	8-25	2012						
XE8	Xeric Uplands	4.8	8-25	2014						
XE9	Xeric Uplands	3.2	8-25	2013						
XE10	Xeric Uplands	3.1	8-25	2009						
XE11	Xeric Uplands	4.2	8-25	2010						

Unless absolutely necessary, fire breaks should not be created along ecotones. Fire breaks along ecotones prevent fires from burning across the landscape between different habitat types, and the trails themselves destroy habitat for species that require a specific ecotonal habitats.

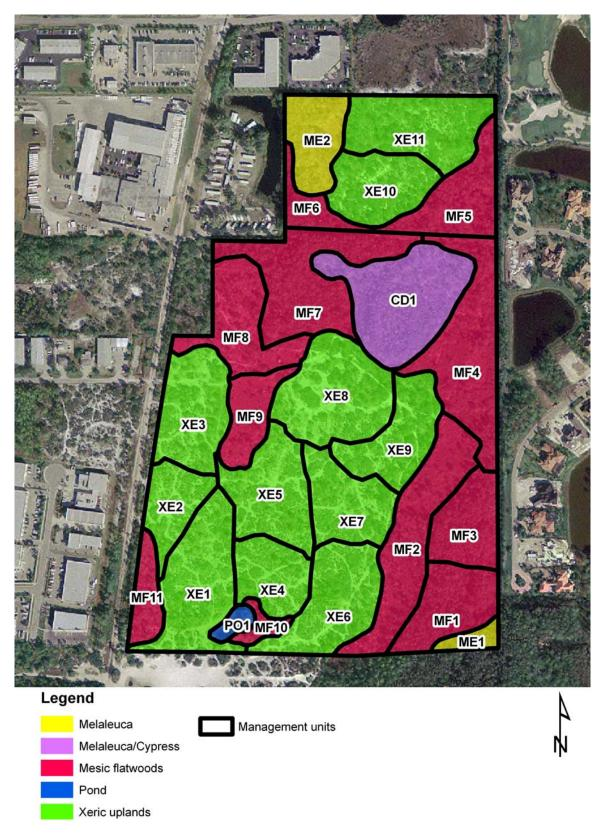


Figure 9: Preliminary Delineation of Fire Lines and Burn Units

Xeric uplands should be burned at an interval of 8-25 years. Summer headfires will probably be needed to ensure that most vegetation ignites and that the fire moves across the habitat. For best results, fire management in xeric uplands at Railhead Scrub should begin after ORV activity has been eliminated and permanent fire breaks have been established. These trails would otherwise limit the ability of the fire to travel across the habitat.

Mesic flatwoods in the center of the site should be burned every 3-7 years. The fire should be allowed to burn into xeric uplands. Mesic flatwoods on slopes, such as along the eastern edge, should be burned every 8-25 years. Burn teams should burn at a time of year when they can do so safely. Depression marshes should be burned following restoration and re-establishment of native vegetation. Burns should be conducted every 3-7 years in the wet season to prevent the destruction of organic soils.

Prior to any prescribed fires, burn teams should assess fuel loads and conduct fuel reduction where necessary, conduct as risk assessment for the planned burn, obtain appropriate permits, and coordinate with local fire officials. Exotic plant species in particular should be removed prior to fires. Additionally, a plan of action to notify surrounding residents who might have health concerns should be established.

If the application of prescribed fire is absolutely impossible there are several alternatives that are available, although much less desirable. These options include herbicide application, mechanical treatment, and grazing. Both herbicide application and mechanical treatments have the disadvantage of requiring that dead woody material be removed from the site following treatment, limiting the amount of decomposing vegetation that would create organic soils. Even with physical removal after treatment, organic matter from all plants on the sites will eventually accumulate, leaving an organic soil, and thereby reducing diversity of native herbs. Grazing, such as by goats, has the disadvantage in introducing trampling effects, nutrients from feces, and possible spread of exotic pest plant seeds.

4.10 Enhance Native and Listed Species Management

The following objectives directly relate to Goal 6:

- **Objective 6a:** Keep an updated inventory and status of listed plant and animal species populations
- **Objective 6b:** Re-establish or establish plant and animal species that have become extirpated form the property
- **Objective 6c:** Re-establish extirpated populations in restored, formerly occupied sites, using plants and animals from nearby populations.
- **Objective 6d:** Establish new population of animals in suitable habitat within their historical ranges if they are currently not known from the property, using animals from closest population.
- **Objective 6e:** Reintroduce the banded wild pine to the Railhead Scrub Preserve if extirpation is confirmed or enhance its population if found.
- **Objective 6f:** Assess the presence and infestation level of upper respiratory tract disease in the gopher tortoise population.

4.10.1 Native Wildlife Management

Management of native animal species at the Railhead Scrub Preserve should correspond with the management goals of the xeric uplands, pine flatwoods, and wetland communities. Maintenance of viable populations of native animal species should be conducted by implementing management measures that maintain the viability of the natural communities at the Preserve. Evidence of use of the Preserve by white-tailed deer has been noted. Any fences constructed to exclude ORV use should be limited to a height that deer can jump over.

4.10.2 Listed Species Management

Railhead Scrub Preserve should be managed to provide habitat for listed species found (or potentially found) on the site. Some of the management recommendations for state and federally listed plant and animal species found on Railhead Scrub Preserve are discussed below.

4.10.2.1 Management of listed plant species

There are 13 rare plant species that have been recorded at Railhead Scrub (Table 5, Section 2.5.1). All rare plants on the site occur in xeric uplands, so management of this ecosystem is the highest priority for the management of rare plants. Management of rare plant species at Railhead Scrub should in general consist of general vegetation management recommendations in 4.8.2, exotic species control in 4.7.1, and fire management in 4.9. Other special needs and recommendations are listed below.

Off road vehicles pose a threat to rare plant species that occur in xeric uplands, including all rare plants recorded from the site. The most critically threatened species is showy dawnflower, which is known from only one other preserve in South Florida. ORVs can easily kill these small plants, and since ORV users commonly break new trails in open sand, the only habitat for this species, it is particularly sensitive.

Special care should be taken whenever management activities take place in the vicinity of rare plant populations. Herbicide applications should ensure that there is no off target damage. Vehicles or other machinery should not be used in xeric uplands off of established trails.

Removal of melaleuca in the cypress dome will impact rare wild pines, including *T. balbisiana* and *T. fasciculata* var. *densispica*, and Florida butterfly orchid, which sometimes grow on this exotic tree. Plants of these species should be relocated prior to removal of melaleuca. It may also be desirable in xeric uplands to remove some populations of orchids and bromeliads prior to prescribed fires and replant them in the restored cypress dome community. Epiphytes are currently common in the community, especially on larger oaks. Fires will probably kill these epiphyte populations, but historically, they probably recruited back into the ecosystem from seed blown in from adjacent cypress communities. Establishment in the cypress dome may provide a seed source for recruitment after fires.

One rare plant species recorded previously on the site by Jim Burch may no longer be present at Railhead Scrub - banded wild pine. If the species is not found in subsequent surveys then it could

be reestablished on the site. Only germplasm from nearby localities should be used. It could be established in xeric uplands.

4.10.2.2 Management of listed animal species

The Railhead Scrub Preserve should be managed to maintain or increase populations of rare animal species if appropriate. Management of rare animal species at the Preserve should correspond with the natural communities management goals. Certain rare animal species should be augmented, reintroduced, or introduced to sites where surveys and research indicates that it would be appropriate.

The main priority shall be the management and inventory of the gopher tortoise population. Other priorities shall include monitoring of the occurrence of eastern indigo snake and gopher frog. The xeric upland communities at the Railhead Scrub Preserve provide suitable habitat for all three species and maintenance of habitat is the key for the protection of these listed species populations. Therefore, general management for this species at the site would be consistent with general vegetation management recommendations in 4.8.2, exotic species control in 4.7.1, and fire management in 4.9.

To protect the tortoise population from direct take such as removal of tortoises for pets or consumption, the Railhead Scrub Preserve should be fenced in a manner that would inhibit easy access to more remote portions of the site occupied by gopher tortoise (e.g., the northern portion of the preserve). Limiting access by ORV would also ensure that tortoises are protected from collisions and burrow collapses by ORV actions.

If any kind of transfer of individuals to the Railhead Scrub Preserve is anticipated as part of management action in the future, attention should be directed to the possibility of the occurrence of upper respiratory tract disease (URTD) in the tortoise population at the Preserve. URTD is a continuing concern for the conservation of the gopher tortoise. It is recommended that a percentage (to be determined as part of the baseline assessment) of the Preserve's tortoise population is tested for the presence of URTD during a baseline survey and at frequency to be determined thereafter. If tortoises were tested serum-positive, coordination with the FWC would be implemented. Proper permit from the FWS is required prior to manipulation of any listed species such as the gopher tortoise.

Managing the Preserve for the benefit of the gopher tortoise will also benefit eastern indigo snakes and gopher frogs if these species are present on the Preserve. Direct census of the tortoise burrows present on the Preserve utilizing a tortoise cam would be beneficial in the possibility of observing within the burrows any eastern indigo snakes or gopher frogs that may be present at the site.

4.11 Develop Required Facilities for Intended Public Uses

Once legal access can be established from the proposed future road to the south of the preserve (Veterans Memorial Boulevard), proper facilities will be developed to provide the general public the required access to the preserve. These facilities will be limited to an entrance road and gate, a paved parking lot, portable restroom, information kiosk and a trail. These facilities are depicted

in the conceptual level masterplan (Figure 10). The site shall adhere to ADA standards for all pathways and facilities onsite. As permitting for each component of the preserve goes forward a review of ADA compliance should be done by the county.

The proposed trail is approximately 3,340 ft long and it will follow existing trails to the extent possible. Two small sections will elevated (boardwalk) to provide the visitors an opportunity for observing scenery and wildlife at the wetlands habitat existing in the preserve. The sections of the elevated trail (boardwalk) are approximately 700 feet in length.

4.12 Establish and Operational Plan for the Railhead Scrub Preserve

This section provides management recommendations for operation of the Railhead Scrub Preserve. It discusses maintenance and budgeting needs, the possibilities for contracting the restoration activities, coordination, and other management issues.

4.12.1 Maintenance

The primary maintenance activities for the preserve will include control of dumping and littering within and around the preserve and trail and facilities maintenance. Particularly important are the security measures to keep intruders out and keeping the signage in good conditions. Signs that effectively convey the desired message provide an opportunity for increasing environmental education and awareness.

4.12.2 Estimated Annual Costs and Funding Sources

Preliminary budget estimates for Railhead Scrub Preserve include cost breakdowns associated with resource restoration and management. The funding source identified for the restoration and management activities is the Conservation Collier Program Management Trust Fund. Table 11 shows the activities planned goals and objectives for the next ten years and the initial and annual cost estimate of each activity. Private conservation organizations may also provide funding for specific projects.

Funding already secured for Conservation Collier for management activities at Railhead Scrub Preserve include a grant from the state (FDEP - \$75,300) to specifically remove melaleuca and a grant from USFWS Partners for \$10,000 for general exotic removal. Similar alternative funding sources, such as mitigation and grant funds, will be sought to supplement existing funding.

The budget in Table 11 represents the actual and unmet budgetary needs for managing the lands and resources of Railhead Scrub Preserve. This budget was developed using data from Conservation Collier and other cooperating entities, and is based on actual costs for land management activities, equipment purchase and maintenance, and for development of fixed capital facilities. The budget below considers available funding and is consistent with the direction necessary to achieve the goals and objectives for Railhead Scrub Preserve.

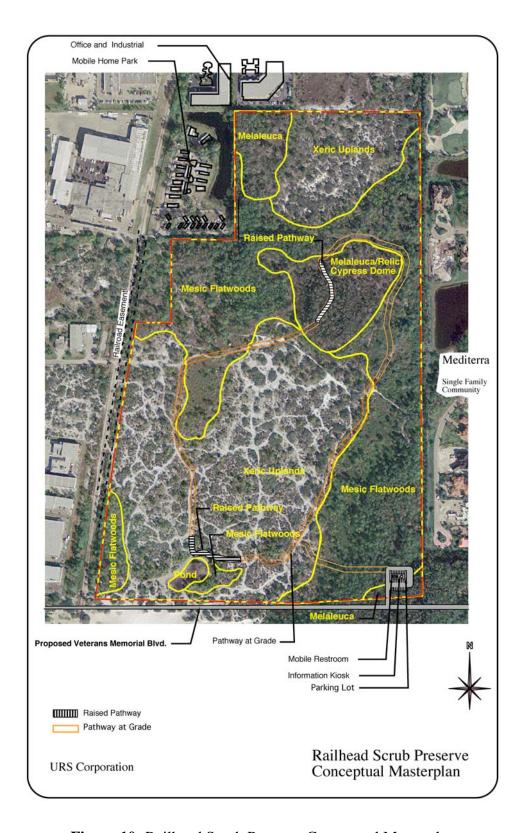


Figure 10: Railhead Scrub Preserve Conceptual Masterplan

Table 11: Estimated Annual Land Management Budget													
		YEARS - Amounts in thousands of dollars											
Item	QTY	Cost (\$)	2007	2008	2009	2010	2011	20122	2013	2014	2015	2016	Total
Facilities Development													
Pavement/Parking (Sq.Ft)	12,000	20		80.0	80.0	80.0							240.0
Trails (LF)	3,640	12						43.7					43.7
Boardwalk/aluminum (LF)	700	200						140.0					140.0
Lighting/ 8' ht Fixture - units	8	1,200						9,6					9.6
Entry Gates,(2)	2	2,000	2.0					2.0					4.0
Perimeter fence (LF)	6,112	20	122.2										122.1
Interior Info signage	20	250						5.0					5.0
Entry signage	1	2,500						2,.5					2.5
Landscape for Visitor Area	1	35,000						35.0					35.0
			124.2	80	80	80	0	225.7	0	0	0	0	589.9
Resource Restoration													0
Establish vegetation monitoring plots and photopoints	24	150	1.8	1.8	1.8	1.8	1.8	1.8	1.8	1.8	1.8	1.8	18.0
Restore ORV Trails (LF)	8,500	12	34.0	34.0	34.0								102.0
Remove exotics from scrubby flatwoods and reduce fuel loads –(treatment)	3	12,500		12.5	12.5	12.5							37.5
Install fire breaks around perimeter (LF)	8,254	10	41.3	41.3									82.5
Burn scrubby flatwoods after trail vegetation has become established (treatment)	75	2.5	11.0	47.0	47.0	47.0	47.0						188.0
Remove Melaleuca from cypress dome and depression marshes (treatment)	4	17.5		35.0	35.0								70.0
Replant cypress dome and depression marshes (treatment)	4	15.0			30.0	30.0							60.0
			77.1	171.6	158.5	78.8	48.8	1.8	0	0	0	0	536.6

_

 $^{^{2}}$ Assumes legal access through Veterans Memorial Boulevard will become possible this year.

Table 11: Estimated Annual Land Management Budget													
		YEARS - Amounts in thousands of dollars											
Item	QTY	Cost (\$)	2007	2008	2009	2010	2011	20122	2013	2014	2015	2016	Total
Regular Maintenance													
Debris and Litter Removal (Tons)	75	25	1.9										1.9
Firebreaks cleanup	8,254	2		16.5	17.0	17.5	18.0	18.6	19.1	19.7	20.3	20.9	167.7
Facilities maintenance (month)	12	200						2.4	2.4	2.4	2.4	2.4	12.0
			1.9	16.5	17	17.5	18	21	21.5	22.1	22.7	23.3	181.5
Educational Materials													
Brochures	200/yr	3	1.0	1.0	1.0	1.0	1.0	1.0	1.0	1.0	1.0	1.0	10.0
Labor Costs													0
Staff cost, (1 fulltime)	1	50,000	50.0	51.5	53.1	54.6	56.3	58.0	59.7	61.5	63.3	65.2	573.2
Total			254.2	320.6	309.6	231.9	124.1	307.5	82.2	84.6	87	89.5	1,891.2

4.12.2 Potential for Contracting Restoration and Management Activities by Private Vendors

A significant number of Railhead Scrub Preserve management operations and restoration activities can be considered for outsourcing. Restoration and management activities that can be considered for outsourcing to private entities are listed in Table 12.

Table 12: Potential Contracting for Restoration and Management Activities								
Activity	Approved	Conditional	Rejected					
Prescribed burning	X		-					
Minor fireline installation	X							
Fireline, fence, and trail maintenance	X							
Fence installation	X							
Roller chopping	X							
Organism inventory and monitoring		X						
Listed species mapping and needs assessment		X						
Restore/enhance encroachment and ruderal areas		X						
Reduce exotic species	X							
literature development and printing		X						
Interpretive signs development and installation		X						
Trail and boardwalk installation	X							
Law enforcement and patrol	X							

4.12.3 Management Zones

Management zones at Railhead Scrub Preserve were developed in such a way as to parallel the main natural communities and sub zones correspond with the boundaries proposed for the most important management tool, which is prescribed burning. The management units that are shown in Figure 9 help to identify existing and potential management concerns and to focus staff efforts to protect the integrity of natural areas.

Re-examination of these management zones should be done every time the plan is revised and updated. These revisions will allow staff to re-assess the overall situation, make any required adjustments, and to modify the zones to reflect changing conditions. One of the goals of this management plan is to utilize management zones around existing natural areas to identify potential management concerns, such as smoke dispersion, exotic and problem animal use, invasive non-indigenous plants, dumping, and other inappropriate uses.

4.12.4 Education and Training

One of the goals of this management plan is to educate the public and local governments concerning resources, issues, and management goals and objectives of Railhead Scrub Preserve. Objectives include:

- Interaction with adjacent landowners via phone, mail, and direct contact regarding management issues, such as exotics, burns, and dumping
- Development of brochures and letters explaining the prescribed burning and exotic species programs
- Development of natural resource educational materials

- Encouragement of adjacent landowners to establish control programs for invasive exotic plants
- Providing of public service announcements to media contacts

4.13 Disaster Preparedness

Because the site is devoted to the maintenance of natural conditions, there has been no disaster plan required for the preserve area itself. Staff will visit the site as soon as possible after storms or other types of natural disasters to evaluate and address any damage that may have occurred, with emphasis on making sure trees from the Preserve have not fallen and damaged properties on the perimeter. Second priority shall be on the trails to make sure they are still passable and undamaged.

1. Life Safety

A safety plan will be prepared for removal of visitors and personnel as well as a fixed set of considerations for removal of personnel and visitors. The plan shall include specific actions when faced with a list of environmental and physical conditions such as wind, rain, fire and any physical danger arising from persons acting in an inappropriate manner.

2. Site Considerations

Because of hazards of wind, water, fire the site should be evaluated on a predetermined basis for the following items:

- Tree trimming plan for perimeter landscape to insure that the material does not present a hazard to surrounding properties. Interior natural material may also be considered.
- Inspections of entry points, including gates, security equipment.
- Inspections for loose perimeter trash both natural and man made.

3. Recovery Plan

A plan should be developed for the period after the disaster to insure as little confusion as possible. Communication and actions should be coordinated as part of the plan in order to get the facility up and running as soon as possible. The priority in this plan shall consider a site inspection for assessing damage to vegetation and to address the needs for removal of debris from a parking area and trails.

4.14 Partnerships and Regional Coordination

There may be opportunities to collaborate with the Collier County Parks and Recreation Department. Other potential partnerships may include, but not be limited to, surrounding residential and commercial property owner associations, the Conservancy of Southwest Florida, The Audubon Society, Florida Wildlife Federation, Collier County Schools and other County Departments, as some goals and purposes will be similar.

4.14.1 Interdepartmental Partnerships and Agreements

Most of the management activities on this preserve will be conducted through contract with oversight by the Collier County Environmental Services Department under the Conservation

Collier Program. Other Collier County Departments that may be involved in management of Railhead Scrub Preserve include:

- Collier County Parks and Recreation Department
- Collier County Facilities Management Department

4.14.2 Cooperating Agencies

The preserve is managed in accordance with all applicable Florida Statutes and administrative rules. Agencies having a major or direct role in the management of the preserve are discussed in relevant portions of this plan. The Department of Agriculture and Consumer Services, Division of Forestry (DOF), assists Conservation Collier staff in the development of wildfire emergency plans and provides the authorization required for prescribed burning. In addition, the Florida Fish and Wildlife Conservation Commission (FFWCC) aids Conservation Collier with wildlife management programs, including the development and management of Watchable Wildlife programs.

4.14.3 Land Use Coordination

The long-term health and connectivity of the preserve will be directly influenced by the surrounding land use. Conservation Collier will work with neighboring landowners and residents to inform the public, Collier County planning staff, and elected officials about the potential impact of proposed land use changes on the preserve and the surrounding area.

In order to educate neighbors as to what to expect living next to a Preserve, annual meetings shall be organized and printed materials (brochures) should be handed out during those meetings or sent by mail.

5.0 Literature Cited

- American Ornithologists' Union (AOU). 1998. Check-list of North American birds. Seventh edition. American Ornithologists' Union, Washington, DC. 829 pp.
- Collier County Environmental Services Department. May, 2006. Conservation Collier. Collier Development Corporation Property Interim Management Plan
- Collier County Environmental Services Department. November, 2004. Conservation Collier America's Business Park Interim Management Plan
- LDC Amendment Request LCD page LDC1:16 and LDC2:5-LDC2:7, LDC section: 1.08.02 and 2.01.03. Environmental Services Department, Conservation Collier Program. Alexandra J. Sulecki. 2005.
- Florida Natural Areas Inventory (FNAI). 2006. Managed Area Tracking Record and Element Occurrence Summary for Trailhead Scrub Preserve. FNAI, Tallahassee, Florida.
- Florida Natural Areas Inventory (FNAI) and Florida Department of Natural Resources (FDNR) 1990. Guide to the Natural Communities of Florida. Florida Natural Areas Inventory and Florida Department of Natural Resources.
- Kline, W.N. and J.G. Duquesnel. 1996. Management of invasive exotic plants with herbicides in Florida. Down to Earth 51(2):22-28. http://www.fleppc.org/Misc/trtguide.pdf
- McCoy, H. J. 1962. Ground-water Resources of Collier County, Florida. Florida Geological Survey, Tallahassee, Florida.
- Miller J. A. 1986. Hydrogeologic Framework of the Floridan Aquifer System in Florida and in parts of Georgia, Alabama, and South Carolina. United States Geological Survey Professional Paper 1403-B. United States Government Printing Office, Washington, D.C.
- Oaks, R.Q. and Dunbar, J.R.. 1974. Post Miocene Stratigraphy of the Central and Southern Atlantic Coastal Plain. Utah State University Press, Logan, Utah.
- Scott, T. M. 1988. Lithostratigraphy of the Hawthorne Group (Miocene). Florida Geological Survey Bulletin No. 59, Tallahassee, Florida
- United States Department of Agriculture, Natural Resources Conservation Service (USDA,NRCS). 1990. Soil Survey of Collier County Area. Collier Soil and water Conservation District, Naples, Florida.
- United States Geological Survey. 1958. Bonita Springs, Florida 7.5Minute Series Topographic Quadrangle.

Wilson, D. E., and D. M. Reeder (editors). 1993. Mammal Species of the World: Taxonomic and Geographic Reference. Second Edition. Smithsonian Institution Press, Washington, DC. xviii + 1206 pp. Available online at: http://www.nmnh.si.edu/msw/.